

PHASE I ENVIRONMENTAL SITE ASSESSMENT REPORT PARCEL NO. 008-261-18 TONOPAH, NEVADA

PREPARED FOR:

Nye County 1510 East Basin Avenue, Suite 2 Pahrump, Nevada 89060

PREPARED BY:

Ninyo & Moore Geotechnical and Environmental Sciences Consultants 6700 Paradise Road, Suite E Las Vegas, Nevada 89119

> November 30, 2009 Project No. 302965001

6700 Paradise Road, Suite E • Las Vegas, Nevada 89119 • Phone (702) 433-0330 • Fax (702) 433-0707



November 30, 2009 Project No. 302965001

Ms. Pam Webster Assistant Nye County Manager 1510 East Basin Avenue, Suite 2 Pahrump, Nevada 89060

Subject: Phase I Environmental Site Assessment Report Parcel No. 008-261-18 Tonopah, Nevada

Dear Ms. Webster:

In accordance with your authorization, Ninyo & Moore has performed a Phase I Environmental Site Assessment of the above-referenced site. The attached report presents our methodology, findings, opinions, and conclusions regarding the environmental conditions at the site. We appreciate the opportunity to be of service to you on this project.

Sincerely, NINYO & MOORE

Ryn C. Jom

Ryan C. Jones, C.E.M. Project Geologist

RCJ/GB/ltk

Distribution: (2) Addressee (1) Ms. MaryEllen Giampaoli

Gregory A. Seck, C.E.M. Chief Environmental Scientist

6700 Paradise Road, Suite E • Las Vegas, Nevada 89119 • Phone (702) 433-0330 • Fax (702) 433-0707

TABLE OF CONTENTS

<u>Page</u>

EX	ECUTIVE SUMMARYES-1
1.	INTRODUCTION
	1.3. Detailed Scope of Services
	1.4.Significant Assumptions31.5.Limitations and Exceptions3
	1.6. Special Terms and Conditions
	1.7. User Reliance
2.	SITE DESCRIPTION
	2.1. Location
	 2.2. Site and Vicinity General Characteristics
	 2.3. Current Use of the Property
	2.4.1. Site Structures
	2.4.2. Roads
	2.4.3. Other Site Improvements
	2.4.4. Heating and Cooling Systems
	2.4.5. Sewage Disposal
	2.4.6. Potable Water
	2.5. Current Uses of the Adjoining Properties
3.	USER PROVIDED INFORMATION
	3.1. Title Records
	3.2. Environmental Liens or Activity and Use Limitations
	 3.3. Specialized Knowledge
	 3.4. Commonly Known or Reasonably Ascertainable Information
	3.6. Owner, Property Manager, and Occupant Information
	3.7. Reason for Performing Phase I
	3.8. Previous Reports and Documents
4.	RECORDS REVIEW
	4.1. Standard Environmental Record Sources
	4.2. Additional Environmental Record Sources
	4.3. Physical Setting Sources
	4.3.1. Site Topography14
	4.3.2. Site Geology15
	4.3.3. Site Hydrology
	4.4. Historical Use Information on the Property
	4.4.1. Historical Property Ownership
	4.4.2. Historical Aerial Photographs
	4.4.3. City Directories



	4.4.4. 4.4.5. 4.5. Histo 4.5.1. 4.5.2. 4.5.3. 4.5.4. 4.5.5.	Fire Insurance Maps Historical Topographic Maps orical Use Information on Adjoining Properties Historical Property Ownership Historical Aerial Photographs City Directories Fire Insurance Maps Historical Topographic Maps	17 18 18 19 19
5.	 5.1. Meth 5.2. Gene 5.3. Exter 5.4. Inter 5.5. Wast 5.6. Stora 	NNAISSANCE odology and Limiting Conditions oral Site Setting rior Observations ior Observations we Management and Regulated Materials uge Tanks ties	20 20 20 22 22 22
6.	6.1. Inter	VS view with Owner view with Local Government Officials	23
7.	7.1. Findi7.2. Conc7.3. Data	OPINIONS, AND CONCLUSIONS ings and Opinions clusions Gaps and Data Failures ations	23 24 24
8.		AL SERVICES	
9.		ES	
10.		ES OF ENVIRONMENTAL PROFESSIONALS	
11.	QUALIFICA	ATIONS OF ENVIRONMENTAL PROFESSIONALS	27

<u>Tables</u>

Table 1 – Summary of Environmental Database Search	8
Table 2 – Aerial Photographs Reviewed for the Property	17
Table 3 – Aerial Photograph Summary for the Property	17
Table 4 – Aerial Photographs Reviewed for Adjoining Properties	19
Table 5 – Aerial Photograph Summary for Adjoining Properties	19

<u>Figures</u> Figure 1 – Site Location Figure 2 – Site Plan

Appendices

- Appendix A Site Photographs
- Appendix B Property Records Documentation
 - B-1 Nye County Tax Assessor Records
 - B-2 Environmental Lien Search Report
- Appendix C Regulatory Records Documentation
- Appendix D Historical Research Documentation
 - D-1 Historical Topographic Maps
 - D-2 Aerial Photograph
- Appendix E Interview Documentation
 - E-1 Owner Interview Documentation
 - E-2 Local Governmental Officials Interview Documentation
- Appendix F Environmental Professional Qualifications

EXECUTIVE SUMMARY

Ninyo & Moore was retained by Nye County to perform a Phase I Environmental Site Assessment (ESA) of approximately 0.728 acres comprised of a single, vacant parcel of land, designated by the Nye County Tax Assessor as parcel number 008-261-18, and located approximately 335 feet southwest of the northwestern corner of the intersection of Air Force Road and United States (U.S.) Highway 95 in Tonopah, Nye County, Nevada. Historical research, document review, and site assessment activities were conducted during the week of October 23, 2009.

In summary, the following items were noted:

- The subject site consists of a single, vacant parcel of land totaling approximately 0.728 acres in area, designated by the Nye County Tax Assessor as parcel number 008-261-18, and located approximately 335 feet southwest of the northwestern corner of the intersection of Air Force Road and U.S. Highway 95 in Tonopah, Nye County, Nevada.
- Based on a review of historical sources the parcel constituting the subject site was historically developed with military housing prior to 1994. By 1994 the military housing had been demolished and the subject site was vacant and has remained vacant to the present.
- During the site visit, Ninyo & Moore observed concrete foundation pads near the southeastern corner of the subject site. In addition, general construction debris, including but not limited to, gravel, soil, bricks, concrete, and trash was observed near the northern and eastern margins of the subject site.
- No drums, unidentified substance containers, or other evidence of the storage or disposal of hazardous substances or petroleum products was observed on the subject site.
- No evidence of aboveground storage tanks (ASTs) or underground storage tanks (USTs) (i.e., fill pipes, vent pipes, and emergency power generators) was observed on the subject site.
- Review of environmental databases indicated that there are no facilities located in the vicinity of the subject site that have handled hazardous materials or petroleum products and/or have been listed as having reported releases of hazardous materials or petroleum products.

• The lack of availability of aerial photographs of the subject site between 1940 and 1994 is considered to be a significant data gap due to the historical usage of nearby properties for mining operations during that period. However, no evidence of off-site historical mining activities that may pose an environmental concern to the subject site was noted.

We have performed a Phase I ESA, in conformance with the scope and limitations of the American Society for Testing and Materials (ASTM) Practice E 1527-05, for the subject property located on parcel number 008-261-18 in Tonopah, Nevada. Any exceptions to or deletions from this practice are described in Section 1.5 of this report. This assessment has revealed no evidence of recognized environmental conditions, as defined in Section 1.1 of this report.

1. INTRODUCTION

Ninyo & Moore was retained by Nye County to perform a Phase I Environmental Site Assessment (ESA) of approximately 0.728 acres comprised of a single, vacant parcel of land, designated by the Nye County Tax Assessor as parcel number 008-261-18, and located approximately 335 feet southwest of the northwestern corner of the intersection of Air Force Road and United States (U.S.) Highway 95 in Tonopah, Nye County, Nevada (hereinafter referred to as the site, subject site, or subject property). The following sections discuss the purpose, the involved parties, the scope of work, and the limitations and exceptions associated with the ESA.

1.1. Purpose

In accordance with the American Society for Testing and Materials (ASTM) Standards on Environmental Site Assessments for Commercial Real Estate E 1527-05, and the Environmental Protection Agency (EPA) proposed rule for All Appropriate Inquiry (AAI) standards as set forth in Title 40 of Code of Federal Regulations (CFR) Section 312.10, the objective of the due diligence Phase I ESA was to identify recognized environmental conditions (RECs), which are defined by ASTM as "the presence or likely presence of any hazardous substance or petroleum products on a property under conditions that indicate an existing release, a past release, or a material threat of a release of any hazardous substances or petroleum products into structures on the property or into the ground, groundwater, or surface water of the property." The work was also conducted in general accordance with EPA's AAI standards, whose objective was to identify conditions indicative of releases and threatened releases of hazardous substances on, at, in, or to the site.

1.2. Involved Parties

Mr. Ryan Jones, of Ninyo & Moore, conducted the site reconnaissance on October 23, 2009, and performed regulatory inquiries. Mr. Gregory A. Beck, of Ninyo & Moore, performed project oversight and quality review. This Phase I ESA was conducted either by and/or under

the supervision of an environmental professional as set forth in 40 CFR, Chapter I, Subchapter J, Part 312.10(b) (40 CFR §312.10[b]).

1.3. Detailed Scope of Services

Ninyo & Moore's scope of services for this Phase I ESA included the following:

- Performance of a site reconnaissance to visually and/or physically observe the interior and exterior of structures and other features on the subject site as well as visible exterior features of adjacent properties to identify areas of possibly contaminated surficial soil or surface water, improperly stored hazardous materials, possible sources of polychlorinated biphenyls (PCBs), and possible risks of contamination from activities at the site and adjacent properties.
- Review of reasonably ascertainable standard environmental record sources including federal, state, and tribal regulatory agency databases for the site and for properties located within a specified radius of the site. The purpose of this review was to evaluate possible environmental impacts to the subject site and vicinity activities. These databases list locations of known hazardous waste sites, landfills, and leaking underground storage tanks (USTs), permitted facilities that utilize USTs, and facilities that use, store, or dispose of hazardous materials and/or petroleum products.
- Review of reasonably ascertainable additional environmental record sources including local records and/or additional state or tribal records for the site and for properties located within a specified radius of the site. The purpose of this review was to evaluate possible environmental impacts to the subject site and vicinity activities. These databases list locations of known hazardous waste sites, solid waste landfills, registered storage tanks, emergency releases, contaminated public wells, facilities that use, store, or dispose of hazardous materials and/or petroleum products, public utility records, and building permits.
- Performance of an environmental lien search in accordance with Section 6.2 of ASTM Standard E 1527-05 and the United States Environmental Protection Agency's All Appropriate Inquiry (AAI) rule (40 CFR Part 312 Section 312.25).
- Review of reasonably ascertainable standard physical setting sources including a current United States Geological Survey (USGS) 7.5-minute topographic map, and possibly including USGS and/or state groundwater and geology maps, and Soil Conservation Service soil maps. The purpose of this review was to note information about the geologic, hydrogeologic, hydrologic, or topographic characteristics of the subject site and vicinity.
- Review of reasonably ascertainable historical documents, including aerial photographs, historical fire insurance rate maps, city directories, and property tax files. The purpose

Ninyo & Moore

of this review was to note any obvious uses of the subject site from the present, back to the subject sites first developed use, or back to 1940, whichever is earlier.

- Performance of interviews with present owners, operators, and occupants of the subject site as well as other knowledgeable parties as appropriate. The purpose of these interviews was to attempt to obtain information relevant to the uses and conditions of the subject site.
- Preparation of this Phase I ESA report documenting methodology; reporting findings significant data gaps, and conclusions; and providing opinions of the impact on the subject site of conditions noted in the findings section regarding recognized environmental conditions at the subject site.

This study did not include an evaluation of geotechnical conditions or potential geologic hazards. In addition, unless otherwise indicated in Section 8 of this report, this Phase I ESA does not include analysis of the following: asbestos-containing material (ACM), methane gas, radon, lead-based paint, lead in drinking water, wetlands, regulatory compliance, cultural and historical resources, industrial hygiene, health and safety, ecological resources, endangered species, indoor air quality including vapor intrusion, or high voltage power lines.

1.4. Significant Assumptions

No significant assumptions are included in this Phase I ESA.

1.5. Limitations and Exceptions

The environmental services described in this report have been conducted in general accordance with current regulatory guidelines and the standard-of-care exercised by environmental consultants performing similar work in the project area. No warranty, expressed or implied, is made regarding the professional opinions presented in this report. Please note that this study did not include an evaluation of geotechnical conditions or potential geologic hazards.

This document is intended to be used only in its entirety. No portion of the document, by itself, is designed to completely represent any aspect of the project described herein. Ninyo &

Ninyo & Moore

Moore should be contacted if the reader requires any additional information or has questions regarding the content, interpretations presented, or completeness of this document.

Our conclusions, recommendations, and opinions are based on an analysis of the observed site conditions and the referenced literature. It should be understood that the conditions of a site could change with time as a result of natural processes or the activities of man at the subject site or nearby sites. In addition, changes to the applicable laws, regulations, codes, and standards of practice may occur due to government action or the broadening of knowl-edge. The findings of this report may, therefore, be invalidated over time, in part or in whole, by changes over which Ninyo & Moore has no control.

This report is intended exclusively for use by the client. Any use or reuse of the findings, conclusions, and/or recommendations of this report by parties other than the client is undertaken at said parties' sole risk.

1.6. Special Terms and Conditions

No special terms and conditions were associated with the subject site.

1.7. User Reliance

This report may be relied upon by, and is intended exclusively for, Nye County, Nevada (client or user). Any use or reuse of the findings, opinions, and/or conclusions of this report by parties other than the client is undertaken at said parties' sole risk.

2. SITE DESCRIPTION

2.1. Location

The subject site comprises approximately 0.728 acres located approximately 335 feet southwest of the northwestern corner of the intersection of Air Force Road and U.S. Highway 95 in Tonopah, Nye County, Nevada. The subject parcel is located in Section 1, Township 2 North, Range 42 East, Tonopah Quadrangle, Nevada and has no assigned address.

A site location map is presented on Figure 1. A site map with additional information concerning the site and surrounding properties is presented on Figure 2. Select photographs taken during the site reconnaissance visits are included in Appendix A.

2.2. Site and Vicinity General Characteristics

The area in the general vicinity of, and including, the subject site consists of undeveloped land, commercially developed land, and vacant land formerly used for military housing.

2.3. Current Use of the Property

The subject site, designated by the Nye County Tax Assessor as parcel number 008-261-18, is vacant land with sparse desert vegetation and a gravel driveway (Gregg Circle), and has a land use code of "100 - Vacant Unknown." A copy of the Nye County Tax Assessor parcel information is included in Appendix B-1.

2.4. Description of Structures, Roads, Other Improvements on the Site

The following paragraphs present descriptions of any structures, roads, and other improvements on the subject site (including heating/cooling, sewage disposal, and potable water systems).

2.4.1. Site Structures

The subject site was historically developed with military housing. Although concrete foundation pads remain on the subject site, no structures are present.

2.4.2. Roads

Air Force Road, a paved road, borders the subject site to the south and Gregg Circle, an unpaved driveway, crosses the subject site from northwest to south.

2.4.3. Other Site Improvements

A sewer manhole cover and basketball hoop were observed near the northern margin of the subject site. No other site improvements were noted on the subject site.

Ninyo « Moore

2.4.4. Heating and Cooling Systems

The subject site has no structures and there are no heating and cooling systems on the site.

2.4.5. Sewage Disposal

According to the Nye County Tax Assessor, there is no septic system located on the subject site. Ninyo & Moore observed a sewer manhole cover believed to be associated with the Tonopah Public Utilities sewer system.

2.4.6. Potable Water

The subject site has no structures. However, based on the historical usage of the site, it may have been connected to a municipal water distribution network at one time.

2.5. Current Uses of the Adjoining Properties

The subject property is bordered to the north and east by commercially developed land (Sierra Pacific Power, Co.); to the south by Air Force Road, across which is residentially developed land and vacant land (parcel numbers 008-261-51 and 008-261-43); and to the west by former military housing (parcel number 008-261-19).

No information was found to suggest that the current uses of adjoining properties involve the use, treatment, storage, disposal or generation of hazardous substances or petroleum products that may represent an environmental concern to the subject site at this time.

3. USER PROVIDED INFORMATION

3.1. Title Records

No title report was provided by the client for purposes of this assessment.

3.2. Environmental Liens or Activity and Use Limitations

Ninyo & Moore conducted an environmental lien search to fulfill the user's responsibilities with regard to review of environmental liens as described in Section 6.2 of ASTM Practice E 1527-05. The environmental lien search was performed by FirstSearch Technology Corporation. The environmental lien search report, dated November 11, 2009, found no environmental liens associated with the subject site. A copy of the environmental lien search is provided as Appendix B-2.

3.3. Specialized Knowledge

Ms. Eileen Christensen, the client contact representative, provided site location and background information. No specialized knowledge or experience pertaining to recognized environmental conditions on the subject site was communicated to Ninyo & Moore during interview or noted during file reviews during the course of this ESA.

3.4. Commonly Known or Reasonably Ascertainable Information

No commonly known or reasonably ascertainable information within the community material to recognized environmental conditions pertaining to the subject site was noted by Ninyo & Moore or communicated to us in writing, in person, or during telephone conversations in the course of this assessment.

3.5. Valuation Reduction for Environmental Issues

This Phase I ESA is being conducted in association with the Nye County Brownfields assessment program for property owned by Nye County. According to information provided by Ms. Christensen, on behalf of the client contact, Ms. Pamela Webster of Nye County, the subject parcel is expected to be included in a land swap for a parcel or parcels of equal value.

3.6. Owner, Property Manager, and Occupant Information

The subject site is owned by the Nye County Treasurer Trustee at P.O. Box 473, Tonopah, Nevada, 89049-0473. The subject site is unoccupied and vacant.

3.7. Reason for Performing Phase I

Ms. Christensen indicated that this Phase I ESA was being performed as part of the Brownfields area inventory and ranking process through the Nye County Brownfields program.

3.8. Previous Reports and Documents

No reports were provided for the purposes of this assessment.

4. **RECORDS REVIEW**

4.1. Standard Environmental Record Sources

A computerized environmental information database search was performed by *Environmental FirstSearch*TM (*FirstSearch*TM) dated October 28, 2009. The *FirstSearch*TM report included federal, state, and local databases. A summary of the environmental databases searched, their corresponding search radii, and number of noted sites of environmental concern, is presented in Table 1. In addition, the *FirstSearch*TM report and a description of the assumptions and approaches to the database search are presented in Appendix C.

Database Name	Agency	Search Radius (miles)	Sites Listed
Federal Records			
National Priority List (NPL)	USEPA	1.00	0
Delisted NPL	USEPA	0.50	0
Sites currently or formerly under review by US EPA (CERCLIS)	USEPA	0.50	0
No Further Remedial Activities Planned (NFRAP)	USEPA	0.50	0
RCRA Corrective Action w/o TSD (CORRACTS)	USEPA	1.00	0
RCRA Treatment, Storage, and Disposal (TSD) Facilities	USEPA	0.50	0
RCRA Large/Small Quantity Generators List (LQ/SQ-GEN)	USEPA	0.25	0
RCRA NLR	USEPA	0.12	0
Federal Engineering and Institutional Controls (IC/EC)	USEPA	0.25	0
Emergency Response Notification System (ERNS) List	NRC	0.12	0

Table 1 – Summary of Environmental Database Search



Database Name	Agency	Search Radius (miles)	Sites Listed
State and Local Recor	ds		
State Sites	NDEP	1.00	0
Permitted as solid waste landfills, incinerators, or transfer stations (SWL)	NDEP	0.50	0
Leaking Underground Storage Tank (LUST) Lists	NDEP	0.50	0
Registered UST/Aboveground Storage Tank (AST) List	NDEP	0.25	0
Voluntary Cleanup Program Sites (VCP)	NDEP	0.50	0
Project Tracking Database State (Brownfields)	NDEP	0.50	0
State Engineering and Institutional Controls (IC/EC)	NDEP	0.25	0
Tribal Records			
Tribal Lands	BIA	1.00	0
Indian LUST	NDEP	0.50	0
Indian UST/AST	EPA Region 9	0.25	0
BIA - Bureau of Indian Affairs NDEP - Nevada Division of Environmental Protection NRC - National Response Center USEPA - United States Environmental Protection Agency			

Table 1 - Summary of Environmental Database Search

The review was conducted to evaluate whether or not the subject site or properties within the vicinity of the subject site have been listed as having experienced significant unauthorized releases of hazardous substances or other events with potentially adverse environmental effects.

The following paragraphs describe the databases that were searched for properties of environmental concern, and include a discussion of the regulatory status of the facilities and potential environmental impact to the subject site (if applicable). The groundwater gradient information provided indicates whether the individual facility is assumed to be upgradient, downgradient, or crossgradient from the subject site in terms of groundwater flow.

United States Environmental Protection Agency, National Priorities List (NPL)

This list identifies hazardous material sites slated for cleanup under the federally sponsored Superfund program. These sites receive remedial funding under Comprehensive Environmental Response, Compensation, and Liability Act (CERCLA). No facilities were listed within a 1-mile radius of the subject site.

United States Environmental Protection Agency, Delisted NPL

This list identifies hazardous material sites deleted from the NPL. The National Oil and Hazardous Substances Pollution Contingency Plan establishes the criteria that USEPA uses to delete sites from the NPL. In accordance with 40 CFR §300.425(e), sites may be deleted from the NPL where no further response is appropriate. No facilities were listed within a 1-mile radius of the subject site.

United States Environmental Protection Agency, CERCLIS List

This list identifies hazardous material sites or environmental incidents recognized and listed on the federal level. Facilities identified by the United States Environmental Protection Agency (USEPA), which may have the potential for releasing hazardous substances into the environment, are listed in the Comprehensive Environmental Response, Compensation and Liability Information System (CERCLIS) database. No facilities were listed within a 0.5mile radius of the subject site.

United States Environmental Protection Agency, NFRAP List

This archive list identifies, to the best of USEPA's knowledge, facilities where assessment has been completed and EPA has determined no further steps will be taken to list this facility on the NPL. This decision does not necessarily mean that there is no hazard associated with the facility; it merely means that, based upon available information, the location is not judged a potential NPL site. No facilities were listed within a 0.5-mile radius of the subject site.

United States Environmental Protection Agency, CORRACTS List

This list identifies RCRA facilities that are undergoing "corrective action." A "corrective action order" is issued pursuant to RCRA when there has been a release of hazardous waste into the environment from a RCRA facility. No facilities were listed within a 1-mile radius of the subject site.

United States Environmental Protection Agency, RCRA TSD List

This list identifies USEPA-listed facilities that report storage, treatment, and/or disposal of hazardous waste (i.e., TSD facility) under the USEPA Resource Conservation and Recovery Act (RCRA) program. No facilities were listed within a 0.5-mile radius of the subject site.

Ninyo & Moore

<u>United States Environmental Protection Agency, RCRA Large-Quantity and Small-</u> <u>Quantity Generator (GEN)</u>

This database identifies USEPA-listed facilities that report generation of reportable quantities of hazardous waste under the RCRA program for the identification and tracking of hazardous waste. The list consists of properties that generate more than 1,000 kilograms (kg) of hazardous waste per month (large quantity generators) and properties that generate less than 1,000 kg of hazardous waste per month (small quantity generators), and is not necessarily indicative of facilities where a release of hazardous substances has occurred. No facilities were listed within a 0.25-mile radius of the subject site.

United States Environmental Protection Agency - RCRA No Longer Regulated (NLR)

This database identifies USEPA-listed facilities that report generation of less than 100 kg of hazardous waste under the RCRA program for the identification and tracking of hazardous waste or do not meet other RCRA requirements. No facilities were listed within a 0.12-mile radius of the subject site.

United States Environmental Protection Agency – US Engineering Controls

A listing of facilities with engineering controls in place. Engineering controls include various forms of caps, building foundations, liners, and treatment methods to create pathway elimination for regulated substances to enter environmental media or effect human health. The subject site was not listed on this database.

United States Environmental Protection Agency – US Institutional Controls

A listing of facilities with institutional controls in place. Institutional controls include administrative measures, such as groundwater use restrictions, construction restrictions, property use restrictions, and post remediation care requirements intended to prevent exposure to contaminants remaining on site. Deed restrictions are generally required as part of the institutional controls. The subject site was not listed on this database.

<u>United States Environmental Protection Agency – Emergency Response Notification</u> System (ERNS)

The ERNS is a national database used to collect information on reported releases of oil and hazardous substances. The database contains information from spill reports made to federal authorities, including the USEPA, the United States Coast Guard, the National Response

Center, and the Department of Transportation (DOT). The subject site was not listed on this database.

<u>Nevada Department of Conservation and Natural Resources, Corrective Action Cases</u> (State Sites)

The Nevada Department of Conservation and Natural Resources, Bureau of Corrective Actions maintains a list of cleanup evaluations and actions regarding sites with actual or potential contamination that could affect groundwater. No facilities were listed within a 1-mile radius of the subject site.

Nevada Department of Conservation and Natural Resources, Landfill List

The Nevada Department of Conservation and Natural Resources maintains lists of facilities including active solid waste disposal sites, inactive or closed solid waste disposal sites, and transfer facilities. No facilities were listed within a 0.5-mile radius of the subject site.

<u>Nevada Department of Conservation and Natural Resources, Leaking Underground</u> <u>Storage Tank (LUST) List</u>

The LUST Information System is maintained by the Nevada Department of Conservation and Natural Resources. It includes sites with tanks under investigation, for potential leaks, confirmed leaks, and those to be closed. No facilities were listed within a 0.5-mile radius of the subject site.

<u>Nevada Department of Conservation and Natural Resources, Underground Storage</u> <u>Tank (UST) and Aboveground Storage Tank (AST) Lists</u>

Information regarding USTs and aboveground storage tanks (ASTs) registered with the Nevada Department of Conservation and Natural Resources is provided on the agency's UST list and AST list. The UST and AST lists consist of properties that have registered tanks, and are not necessarily indicative of sites where a release of hazardous substances has occurred. No facilities were listed within a 0.25-mile radius of the subject site.

<u>Nevada Department of Conservation and Natural Resources - State Engineering Controls</u>

A listing of facilities with engineering controls in place. Engineering controls include various forms of caps, building foundations, liners, and treatment methods to create pathway elimination for regulated substances to enter environmental media or effect human health. The subject site was not listed on this database.

<u>Nevada Department of Conservation and Natural Resources - State Institutional Controls</u>

A listing of facilities with institutional controls in place. Institutional controls include administrative measures, such as groundwater use restrictions, construction restrictions, property use restrictions, and post remediation care requirements intended to prevent exposure to contaminants remaining on site. Deed restrictions are generally required as part of the institutional controls. The subject site was not listed on this database

<u>Nevada Division of Environmental Protection, Voluntary Cleanup Program Sites</u> (VCP)

The Voluntary Cleanup Program provides relief from liability to owners who undertake cleanups of contaminated properties under the oversight of the Nevada Division of Environmental Protection (NDEP). No facilities were listed within a 0.5-mile radius of the subject site.

<u>Nevada Department of Conservation and Natural Resources, Project Tracking Database (Brownfields)</u>

Brownfields sites included in the Project Tracking Database. The term "Brownfields" is used to describe abandoned, idled, or underused industrial or commercial properties taken out of productive use because of real or perceived risks from environmental contamination. The State of Nevada has initiated Brownfields, a land-recycling program, to provide an opportunity to redevelop these undesirable properties and revitalize communities. No facilities were listed within a 0.5-mile radius of the subject site.

United States Geological Survey, Indian Reservations (INDIAN RESERV)

Indian administered lands of the United States that have any area equal to or greater than 640 acres. No facilities were listed within a 1-mile radius of the subject site.

<u>United States Environmental Protection Agency, Leaking Underground Storage Tanks</u> <u>on Indian land (INDIAN LUST R9)</u>

LUSTs on Indian land in Arizona, California, New Mexico, and Nevada. No facilities were listed within a 0.5-mile radius of the subject site.

Ninyo & Moore

<u>United States Environmental Protection Agency, Underground Storage Tanks on In-</u> dian land (INDIAN UST R9)

USTs on Indian land in Arizona, California, New Mexico, and Nevada. No facilities were listed within a 0.25-mile radius of the subject site.

4.2. Additional Environmental Record Sources

Ninyo & Moore reviewed NDEP records on the Bureau of Corrective Actions (BCA) Download Database. Records including UST lists organized by facility number, owner information, and facility addresses were reviewed for facilities located in the site vicinity zip code(s). In addition, the list of corrective action and LUST sites as compiled by NDEP-BCA were reviewed for facilities located in the site vicinity zip code(s). No facilities were noted.

Ninyo & Moore reviewed USEPA records on the Enforcement and Compliance History Online (ECHO) Database. Records including RCRA generators were reviewed for facilities located in the site vicinity zip code. In addition, facilities with compliance violations were reviewed for the site vicinity zip code(s). No sites were listed within the site vicinity zip code.

4.3. Physical Setting Sources

The following sections include discussions of topographic, geologic, and hydrogeologic conditions in the vicinity of the site, based upon our document review and our visual reconnaissance of the site and adjacent areas.

4.3.1. Site Topography

The USGS Tonopah Quadrangle, Nevada, 7.5-minute series topographic map, dated 1960 (photorevised 1982), shows the site to be at an elevation of approximately 6,180 feet above mean sea level with drainage of the site toward the northeast. A copy of the topographic map is included in Appendix D-1.

4.3.2. Site Geology

Tonopah is located in northwestern Nye County, which lies near the center of the Great Basin section of the Basin and Range physiographic province. Within this section, sub parallel north-trending elongate mountain ranges rise abruptly from and are separated by broad intermountain valleys.

Tonopah is located at the southern end of the San Antonio Mountains, most of which lie within northern Nye County that are about 30 miles in length and as much as 13 miles wide. Summit elevations at the north end of the range are greater than 8,000 feet but diminish southward to between 6,000 to 7,000 feet above mean sea level.

Deformed and altered Tertiary volcanic rocks crop out beneath the Fraction Tuff near Tonopah and locally along the west side of the San Antonio range. The Fraction Tuff is classed as a rhyolitic unit. The volcanic rocks at Tonopah are distinctive and include the Mizpah Trachyte, Siebert Tuff, and Oddie Rhyolite. The Siebert Tuff in the Tonopah area inter-tongues extensively with basaltic rocks. The Mizpah Trachyte was the principal ore-bearing formation at Tonopah.

The subject site is located near several mountains with ephemeral washes that carry sediments to alluvial fan deposits on the mountain flanks. These alluvial fan deposits consisting of mixtures of gravelly sand and silty sand underlie the subject site. As the distance increases from the source rock area, the sediments carried down to the alluvial fans become increasingly finer grained.

4.3.3. Site Hydrology

The following sections discuss the site hydrology in terms of both surface waters and groundwater.

4.3.3.1. Surface Waters

No natural surface water bodies, including ponds, streams, or other bodies of water, are present on the site. However, drainage ditches were observed near the northern and eastern margins of the subject site.

Ninyo & Moore

4.3.3.2. Groundwater

Review of the Nevada Division of Water Resources well log database indicated that no well logs or static water level records were available for the subject property or vicinity. Based on topography, groundwater flow direction in the vicinity of the subject property is believed to be toward the northeast.

4.4. Historical Use Information on the Property

Ninyo & Moore conducted a historical record search for the subject site. This included a review of one or more of the following resources that were found to be both reasonably ascertainable and useful for the purposes of this Phase I ESA: historical aerial photographs, historical fire insurance maps, historical topographic maps, land use records, interviews with property representatives, and reviews of prior environmental assessment reports regarding the site. The following sections summarize information obtained from the historical sources utilized for this assessment.

4.4.1. Historical Property Ownership

Although a title search was not included in the scope of work for the subject site, historical property ownership records were reviewed on the website of the Nye County Tax Assessor. No ownership entries of environmental concern were noted in the record.

4.4.2. Historical Aerial Photographs

Selected historical aerial photographs dating from between 1994 and 2008 were available and reviewed for the subject site. Aerial photographs prior to 1994 were not readily available. The lack of availability of aerial photographs between 1940 and 1994 may be a significant data gap due to the historical usage of nearby properties for mining operations during that period. However, no evidence of on-site historical mining activities that may pose an environmental concern to the subject site was noted. A listing of the photographs reviewed is presented in Table 2. Table 3 summarizes notable observations from each photograph. A copy of the 2008 aerial photograph of the subject site and vicinity is included in Appendix D-2.

Date	Photograph Identification	Scale	Source
1994	Website	Unknown	A
2006	Website	1:2,400	В
2008	Unknown	Unknown	C
Sources: A – Terraserver-USA Website			
B – Historical Aerials Website			
C – Google Earth			

Table 3 – Aerial Photograph Summary for the Property
--

Year	Aerial Photograph Description
1994	The site is evident as vacant land. An unpaved driveway (Gregg Circle) crosses the subject site from northwest to south. A concrete pad is evident near the southeast corner of the subject site.
2006	No significant changes from the 1994 photograph.
2008	No significant changes from the 2006 photograph.

4.4.3. City Directories

There was no city directory coverage for the subject site. The lack of city directory coverage for the subject site from 1940 to the present is not considered a significant data failure due to the historical usage of the subject site and the availability of other historical resources (e.g. topographic maps and aerial photographs).

4.4.4. Fire Insurance Maps

There was no Sanborn fire insurance map coverage for the subject site. This is not considered a significant data failure due to the availability of other historical resources (e.g. topographic maps and aerial photographs).

4.4.5. Historical Topographic Maps

The USGS Tonopah Quadrangle, Nevada, 15-minute series topographic map, dated 1961, depicts the site as undeveloped land. No items of potential environmental concern for the subject site were noted on this topographic map.

The USGS Tonopah Quadrangle, Nevada, 7.5-minute series topographic map, dated 1960 (photorevised 1982) depicts the subject site as undeveloped land. No items of

potential environmental concern for the subject site were noted on this topographic map. Copies of the historical topographic maps are provided in Appendix D-1.

4.5. Historical Use Information on Adjoining Properties

Ninyo & Moore conducted a historical record search for the adjoining properties. This included a review of one or more of the following sources found to be both reasonably ascertainable and useful for the purposes of this Phase I ESA: historical aerial photographs, historical fire insurance maps, historical topographic maps, land use records, interviews with property representatives, and reviews of prior environmental assessment reports regarding neighboring properties. The following sections summarize information obtained from the historical sources utilized for this assessment.

4.5.1. Historical Property Ownership

Although a title search was not included in the scope of work for the site vicinity, historical property ownership records for adjoining properties were reviewed on the website of the Nye County Tax Assessor. No ownership entries of environmental concern were noted in the record.

4.5.2. Historical Aerial Photographs

Selected historical aerial photographs dating from between 1994 and 2008 were available and reviewed for the subject site vicinity. Aerial photographs prior to 1994 were not readily available. The lack of availability of aerial photographs prior to 1994 is considered to be a significant data failure due to historical usage of the surrounding property for mining operations during that period. A listing of the photographs reviewed is presented in Table 4. Table 5 summarizes notable observations from each photograph. A copy of the 2008 aerial photograph of the subject site and vicinity is included in Appendix D-2.

Date	Photograph Identif	ication Scale	Source
1994	Website	Unknown	A
2006	Website	1:2,400	B
2008	Unknown	Unknown	C
Sources: A – Terraserve	er-USA Website		
B – Historical	Aerials Website		
C – Google Ea	rth		

 Table 4 – Aerial Photographs Reviewed for Adjoining Properties

Table 5 - Aerial Photograph Summary for Adjoining Properties

Year	Aerial Photograph Description
1994	U.S. Highway 95 is evident to the north and east of the subject site. Air Force Road and residential development are evident to the south of the subject site.
2006	No significant changes from the 1994 photograph.
2008	No significant changes from the 2006 photograph.

4.5.3. City Directories

There was no city directory coverage for the subject site vicinity. The lack of city directory coverage for the subject site vicinity from 1940 to the present is not considered a significant data failure due to the availability of other historical resources (e.g. topographic maps and aerial photographs).

4.5.4. Fire Insurance Maps

There was no Sanborn fire insurance map coverage for the subject site vicinity. This is not considered a significant data failure due to the availability of other historical resources (e.g. topographic maps and aerial photographs).

4.5.5. Historical Topographic Maps

The USGS Tonopah Quadrangle, Nevada, 15-minute series topographic map, dated 1961, depicts the site vicinity as a mix of developed and undeveloped land. U.S. Highway 95 is evident as a paved highway to the north and east of the subject site. Air Force Road and residential development are evident to the south of the subject site. Isolated prospect sites are evident to the north and west of the subject site. No items of potential environmental concern for the subject site were noted in the vicinity of the subject site on this topographic map.

The USGS Tonopah Quadrangle, Nevada, 7.5-minute series topographic map, dated 1960 (photorevised 1982), depicts the site vicinity as a mix of residentially developed and undeveloped land. U.S. Highway 95 is evident as a paved highway to the north and east of the subject site. Air Force Road and residential development are evident to the south of the subject site. Residential development is evident to the east of the subject site. No items of potential environmental concern for the site and vicinity were noted on this topographic map. Copies of the historical topographic maps are provided in Appendix D-1.

5. SITE RECONNAISSANCE

5.1. Methodology and Limiting Conditions

On October 23, 2009, Mr. Ryan Jones, of Ninyo & Moore, conducted a site reconnaissance of the subject property. The reconnaissance involved a walking tour of the site and visual observations of adjoining properties.

During the site reconnaissance visit, Ninyo & Moore inspected the subject site for evidence suggesting the use, treatment, storage, disposal, or generation of hazardous substances or petroleum products on the subject site. Ninyo & Moore observed no such evidence.

5.2. General Site Setting

The subject site is comprised of vacant, previously developed land with sparse desert vegetation and a gravel driveway (Gregg Circle), totaling approximately 0.728 acres. The subject property is bordered by commercial, residential, and vacant land.

5.3. Exterior Observations

The subject property was traversed and was observed from adjacent public thoroughfares.

Easements

The environmental lien search report did not indicate that there were any easements associated with the subject site.

Ninyo « Moore

Pits, Ponds, or Lagoons

No pits, ponds, or lagoons were observed on the subject site.

Stained Soil or Pavement

No stained soil was observed on the subject site.

Stressed Vegetation

No stressed vegetation was observed on the subject site.

Solid Waste

General construction debris, including but not limited to, gravel, soil, bricks, concrete,

and trash was observed near the northern and eastern margins of the subject site.

Wastewater

There were no sources of wastewater observed on the subject site.

Wells

No water supply or groundwater monitoring wells were observed on the subject site.

Septic Systems

No septic system was observed on the subject site. Ninyo & Moore observed a sewer manhole cover believed to be associated with the Tonopah Public Utilities sewer system.

Odors

No odors were noted on the subject site.

Pools of Liquid

No exterior pools of liquid were observed on the subject site.

Drums

No drums were observed on the subject site.

Hazardous Substance and Petroleum Containers

No hazardous substance or petroleum containers were observed on the subject site.

Unidentified Substance Containers

No unidentified substance containers were observed on the subject site.

Polychlorinated Biphenyls (PCBs)

Polychlorinated biphenyls are known hazardous materials that are found in coolants or lubricating oil used in some electrical transformers, hydraulic elevators, light ballasts, electrical panels, or other equipment. Utility companies, including Sierra Pacific Power Company (SPPC) often own transformer equipment and typically assume responsibility for repair or replacement of damaged or leaking units and for required cleanup or remediation activities. Indications of damage or leakage should be immediately reported to SPPC.

One pole-mounted electrical transformer was observed on the northeast corner of the subject site. No evidence of leaks or staining was observed in the vicinity of the transformer.

5.4. Interior Observations

The subject site was historically developed with military housing. However, no structures are present on the subject site.

5.5. Waste Management and Regulated Materials

No regulated materials were noted on the subject site.

5.6. Storage Tanks

No evidence of ASTs or USTs (i.e., fill pipes, vent pipes, and emergency power generators) was observed on the subject site.

5.7. Utilities

Although the subject site has no utility service, Sierra Pacific Power Company (SPPC) supplies electrical service to the site vicinity. Since no natural gas service is available in Tonopah, propane ASTs provided by either AmeriGas or Suburban Propane are utilized for gas service. The Town of Tonopah Public Utilities department provides municipal potable water and sanitary sewer to the site vicinity.

6. INTERVIEWS

Interviews with present owners, operators, and/or occupants of the subject site, as well as other knowledgeable parties as appropriate, is mandated by ASTM Practice 1527-05. The objective of the interviews is to obtain information indicating recognized environmental conditions in connection with the subject site.

6.1. Interview with Owner

Ninyo & Moore requested that Mr. James Eason, the Tonopah Town Manager complete the owner questionnaire. The questionnaire completed by Mr. Eason is provided as Appendix E-1. Mr. Eason was unaware of any present or historical environmental concerns at the subject site.

6.2. Interview with Local Government Officials

The NDEP and the Nevada State Fire Marshall require a physical address to request and review files. The subject site has no assigned physical address, therefore, no files were available for review. The regulatory response from NDEP is presented in Appendix E-2.

7. FINDINGS, OPINIONS, AND CONCLUSIONS

Based upon the results of this Phase I ESA, the following findings, opinions, and conclusions are provided.

7.1. Findings and Opinions

- The subject site consists of a single vacant parcel of land totaling approximately 0.728 acres in area, designated by the Nye County Tax Assessor as parcel number 008-261-18, and located approximately 335 feet southwest of the northwestern corner of the intersection of Air Force Road and U.S. Highway 95 in Tonopah, Nye County, Nevada.
- Based on a review of historical sources the parcel constituting the subject site was historically developed with military housing prior to 1994. By 1994 the military housing had been demolished and the subject site was vacant and has remained vacant to the present.

302965001R_ESA

Ninyo & Moore

- During the site visit, Ninyo & Moore observed concrete foundation pads near the southeastern corner of the subject site. In addition, general construction debris, including but not limited to, gravel, soil, bricks, concrete, and trash was observed near the northern and eastern margins of the subject site.
- No drums, unidentified substance containers, or other evidence of the storage or disposal of hazardous substances or petroleum products was observed at the subject site during the site reconnaissance.
- No evidence of ASTs or USTs (i.e., fill pipes, vent pipes, and emergency power generators) was observed on the subject site.
- Review of environmental databases indicated that there are no facilities located in the vicinity of the subject site that have handled hazardous materials or petroleum products and/or have been listed as having reported releases of hazardous materials or petroleum products.

7.2. Conclusions

This Phase I ESA was performed in conformance with the scope and limitations of the American Society for Testing and Materials Practice E 1527-05. Any exceptions to or deletions from this practice are described in Section 1.5 of this report. This assessment has revealed no evidence of recognized environmental conditions, as defined in Section 1.1 of this report.

7.3. Data Gaps and Data Failures

The following data gap was encountered during performance of this ESA.

• Aerial photographs for the subject site and vicinity from between 1940 and 1994 were not reasonably ascertainable. This is considered to be a significant data gap due to the historical usage of nearby properties for mining operations during that period. However, no evidence of off-site historical mining activities that may pose an environmental concern to the subject site was noted.

The following data failures were encountered during performance of this ESA.

• No Sanborn fire insurance map coverage was available for the subject site and vicinity. This is not considered a significant data failure due to the availability of other historical resources (e.g. topographic maps and aerial photographs).

• Cross directories were not available for the subject site and vicinity. The lack of cross directories is not considered a significant data failure due to the availability of other historical resources (e.g. topographic maps and aerial photographs).

7.4. Deviations

No deviations from the ASTM Practice E 1527-05 and EPA's All Appropriate Inquiry (AAI) standards as set forth in § 312.10 of CFR Chapter 40 Section 312 were noted during the preparation of this report.

8. ADDITIONAL SERVICES

No additional services were performed during the preparation of this report.

9. **REFERENCES**

- ASTM International, 2005, Standard Practice for Environmental Site Assessments: Phase I Environmental Site Assessment Process, Designation E-1527-05.
- FirstSearch Technology Corporation, 2009, Environmental Lien Report, APN 008-261-18, Tonopah, NV 89049, dated November 11, 2009.

Environmental FirstSearch[™] Report dated October 28, 2009.

Nevada Division of Water Resources, 2009, Online Well Log Database.

Nye County Assessor, 2009, Online Property Information Search.

United States Environmental Protection Agency, 2006, Innocent Landowner, Standards for Conducting All Appropriate Inquiries, 40 CFR Part 312.

United States Environmental Protection Agency, 2006, Enforcement and Compliance Online.

- United States Geological Survey, 1961, Tonopah Quadrangle, Nevada, 15-minute series topographic map, Scale 1:62,500.
- United States Geological Survey, 1960 (photorevised 1982), Tonopah Quadrangle, Nevada, 7.5-minute series topographic map, Scale 1:24,000.

10. SIGNATURES OF ENVIRONMENTAL PROFESSIONALS

Ryan C. Jones, C.E.M.

Project Geologist

my A. Kad

Chief Environmental Scientist

11. QUALIFICATIONS OF ENVIRONMENTAL PROFESSIONALS

As required by 40 CFR §312.21(d) the following statement is included:

I declare that, to the best of my professional knowledge and belief, I meet the definition of Environmental Professional as defined by §312.10 of 40 CFR 312. I have the specific qualifications based on education, training, and experience to assess a property of the nature, history, and setting of the subject property. I have developed and performed the all appropriate inquiries in conformance with the standards and practices set forth in 40 CFR Part 312.

In accordance with the Nevada Revised Statutes 459.500, Section 1, a holder of a certificate who

is responsible for a service requiring certification shall ensure that each document relating to the

service includes the following language:

I, Ryan C. Jones, hereby certify that I am responsible for the services described in this document and for the preparation of this document. The services described in this document have been provided in a manner consistent with the current standards of the profession and to the best of my knowledge comply with all applicable federal, state, and local statutes, regulations, and ordinances.

Ryan C. Jones, C.E.M.

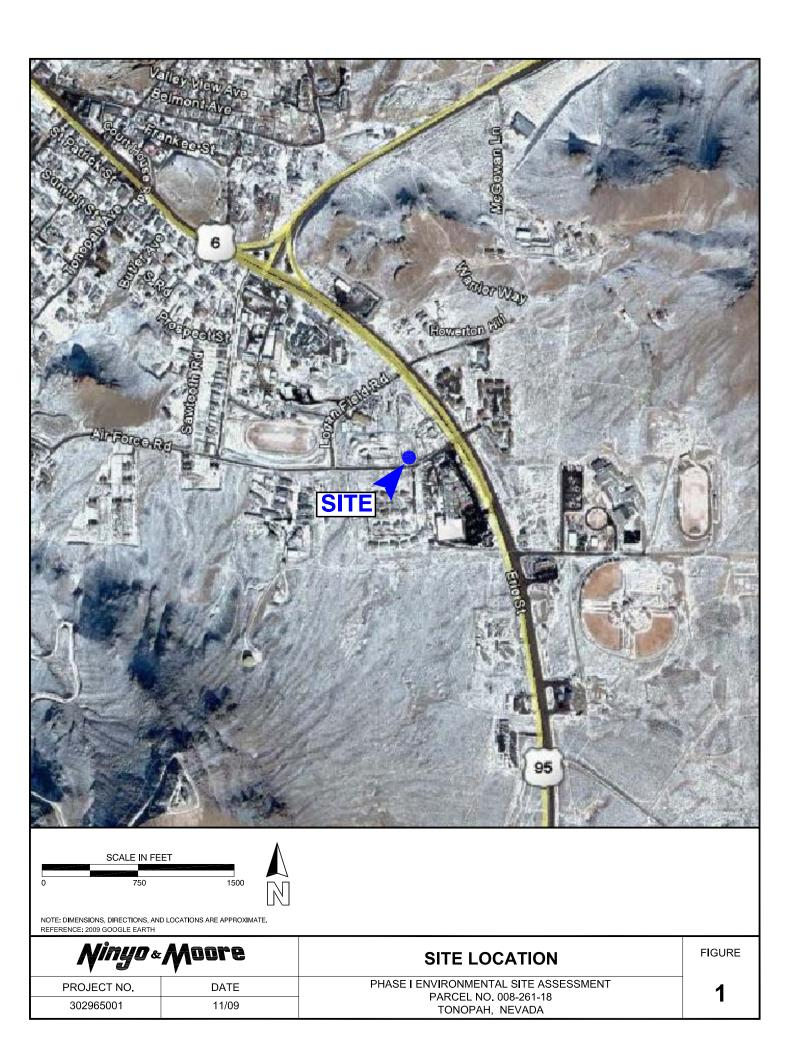
11/30/09 Date

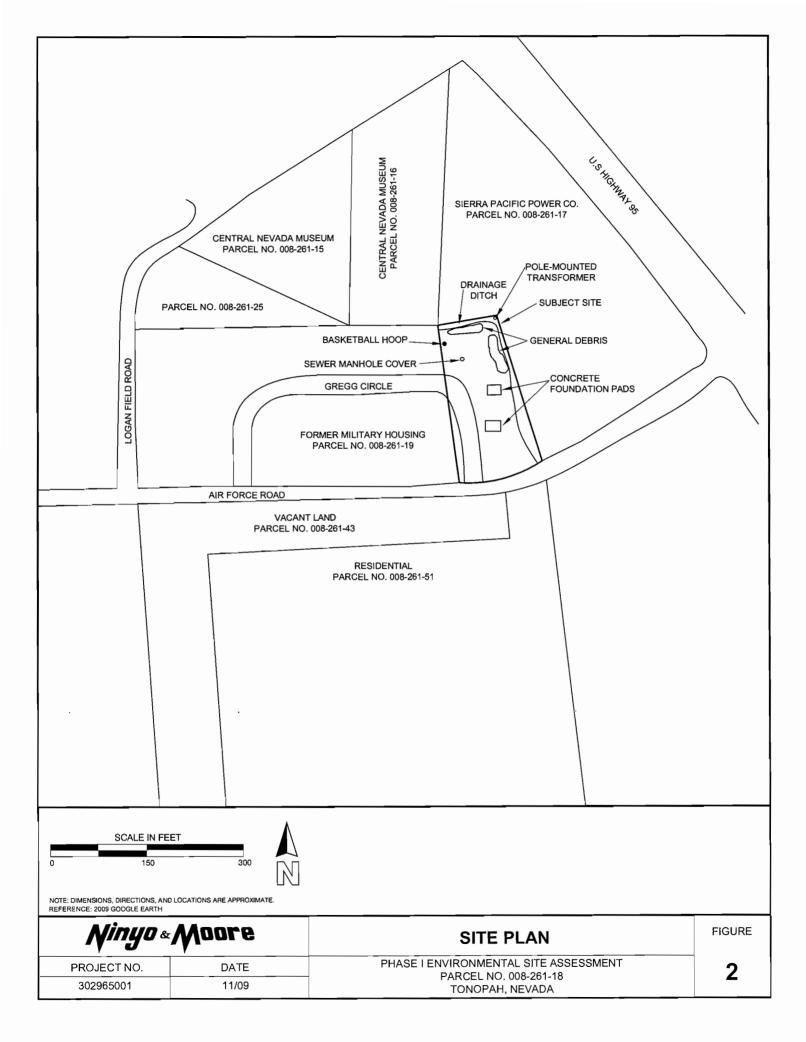
Ryan C. Jones, C.E.M. Certified Environmental Manager No. 2129 Expires: October 18, 2011

Resumes, which document the professional qualifications, pursuant to 40 CFR §312.10(b)(2), of the persons that prepared and reviewed this report are provided as Appendix F.

FIGURES







APPENDIX A

SITE PHOTOGRAPHS





Photograph 1: View of subject site, facing north.



Photograph 2: View of subject site, facing northeast.



Photograph 3: View of old military sign located near southern margin of subject site, facing northwest.



Photograph 4: View of northern adjoining Sierra Pacific Power Company property and pole-mounted transformer, facing northeast.



Photograph 5: View of eastern adjoining Sierra Pacific Power Company property, facing east.




Photograph 6: View of southern adjoining vacant and residential properties, facing south across Air Force Road.



Photograph 7: View of western adjoining vacant property, facing southwest.



Photograph 8: View of concrete foundation pad near southeast corner of subject site, facing south.



Photograph 9: View of general debris near northern margin of subject site, facing northwest.



Photograph 10: View of trash on subject site.



Photograph 11: View of sewer manhole cover on northern portion of subject site.



Photograph 12: View of basketball hoop on northwest corner of subject site, facing east.

APPENDIX B

PROPERTY RECORDS DOCUMENTATION

B-1 - Nye County Tax Assessor Records B-2 - Environmental Lien Search Report



APPENDIX B-1

PROPERTY RECORDS DOCUMENTATION

Nye County Tax Assessor Records

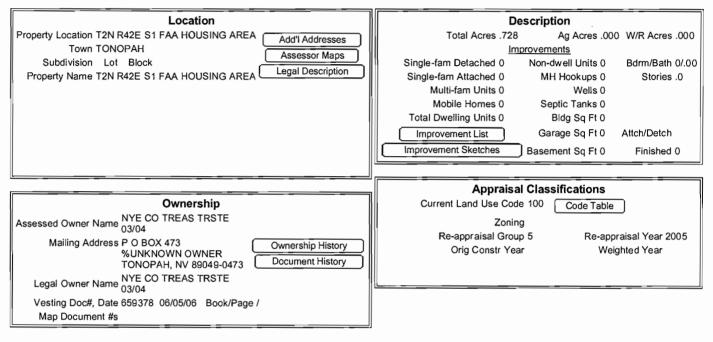
٠







Parcel Detail for Parcel # 008-261-18



	Valuation							
	Working Year Closed/Reopened Prior Year 2010-11 Year 2009-10 2008-09							
Land	7,280	7,280	7,280					
Improvements	0	0	0					
Personal Property	0	0	0					
Ag Land	0	0	0					
Exemptions	0	0	0					
Net Assessed	7,280	7,280	7,280					

Ownership History for Parcel # 008-261-18

Current Owners			Prior	Owne	ers
Name	From		Name	From	To
NYE CO TREAS TRSTE 03/04 P O BOX 473 %UNKNOWN OWNER TONOPAH, NV 89049-0473	2008				
UNKNOWN OWNER P O BOX 473 %UNKNOWN OWNER TONOPAH, NV 89049-0473	2007				

NOTE: This is not a complete history and should not be used in place of a title search.

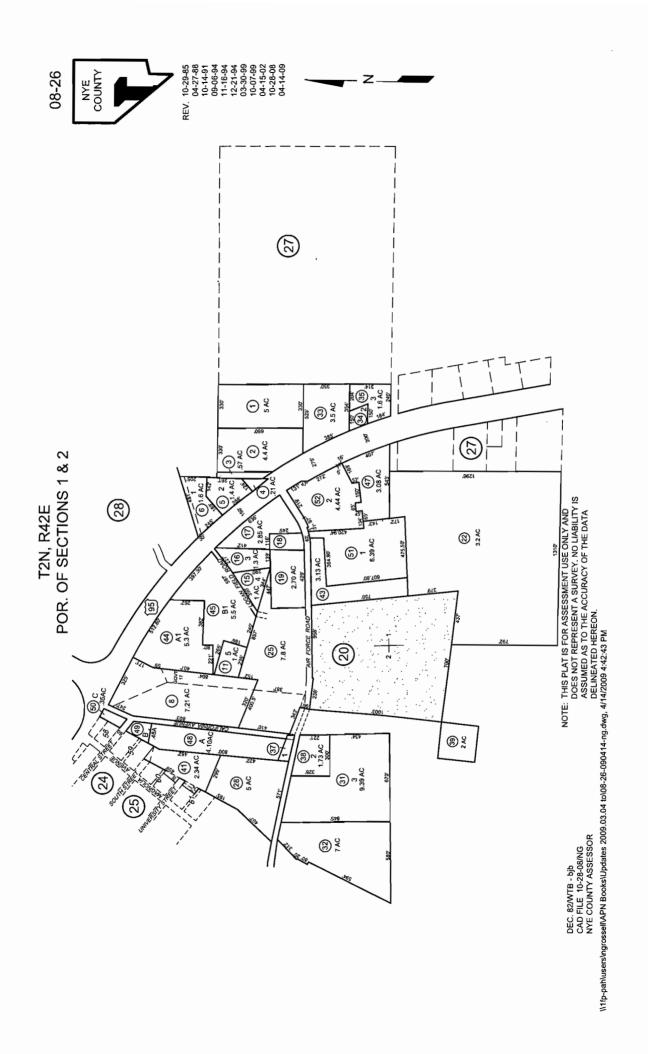
Close Window

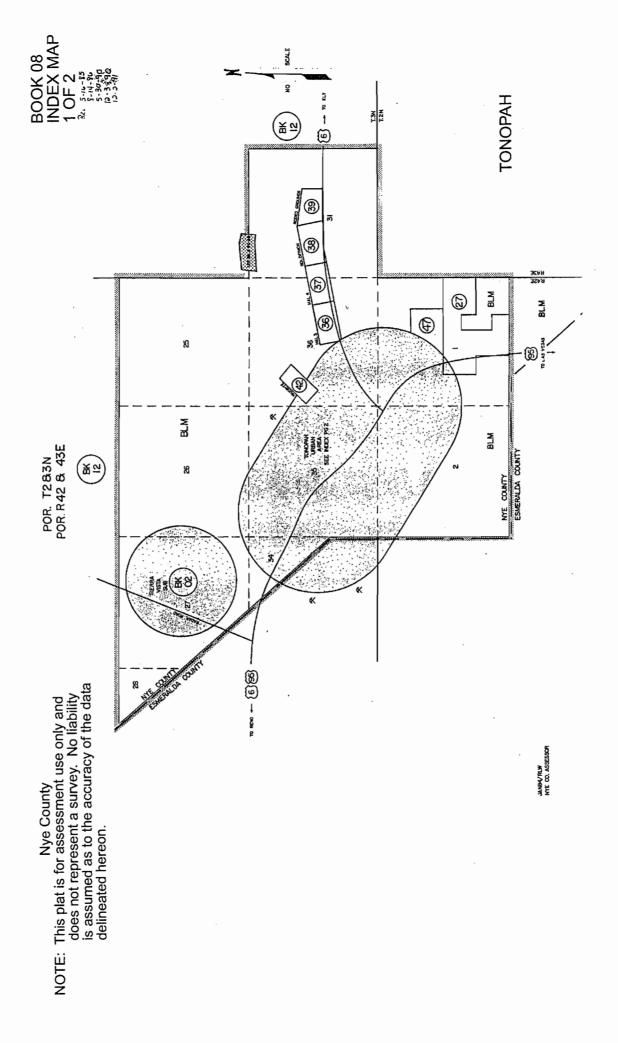
Document History for Parcel # 008-261-18

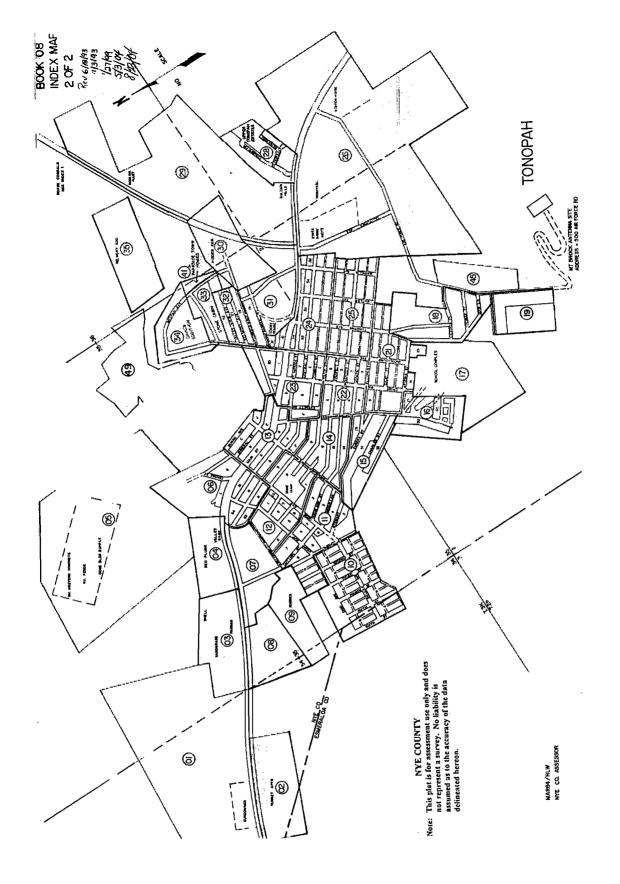
Туре	Description/Name	Doc #	Sfx	Date	Cost	Book	Page(s)
***	*** No Document History Found ***	*****	*	*****	****	***	*****

NOTE: This is not a complete history and should not be used in place of a title search.

Close Window







APPENDIX B-2

PROPERTY RECORDS DOCUMENTATION

Environmental Lien Search Report



1



November 11, 2009

CLIENT

Ninyo and Moore Attn: Ryan Jones 6700 Paradise Road, Suite E Las Vegas, Nevada 89119

SITE

No Site Address Tonopah, NV 89409 Nye County

Client #: 302965001

Banks Project #: ES58853



LIEN SEARCH REPORT

PROPERTY DESCRIPTION

LEGAL DESCRIPTION:	See Attached
SUBJECT PARCEL	008-261-18
NUMBER:	
CURRENT OWNER(S):	Gary S. Budahl, Nye County Treasurer

Lien Search Result

No environmental liens or activity/use limitations (AUL's) found for subject property from 1985 to current. Nevada does not appear to be a Superlien State.



LIEN SEARCH REPORT

RESEARCH NOTES

Notes:

ASTM Notes:	ASTM E 1527-05, on Historical Use Information requires a review of " <i>Reasonably</i> Ascertainable standard historical sources."
	"Reasonably Ascertainable means information that is publicly available, obtainable from a source with reasonable time and cost constraints, and practically reviewable."
	This task requires reviewing only as many of the standard historical sources as are necessary, and that are reasonably ascertainable and likely to be useful.
	Banks Environmental Data, Inc. has determined that the ASTM E 1527-05, Section 8.3.4.4 requirements (as it pertains to methods and locations of research) have been met for the subject property searched in this report.
Environmental Liens:	No environmental liens or activity/use limitations (AUL's) identified.

RESOURCES & LIMITATIONS

Banks Environmental Data, Inc. (Banks) has completed you request for an Environmental Lien Search for the above site. The information in this report has been produced from a limited search of the public land records and/or real property records of the county back to at least the mid 1980's up through the indicated date as shown on this report. This limited search includes only environmental liens and restrictions. This report is being provided for use only as a limited part of an overall Phase I Environmental Site Assessment as performed by a qualified Environmental Engineer/Consultant as specified in the ASTM Standard E 1527-05 and as specified in the Comprehensive Environmental Response, Compensation and Liabilities Act of 1980, as amended, and may not be relied upon for any other purpose.

This report is not to be considered an Abstract, a Title Commitment, Title Opinion, Title Guaranty, or a representation of the legal status of the property. The information presented is simply a report of instruments filed of record pertaining to the above property and was obtained from the county public records. No guaranty as to the integrity or correctness of said records is implied.



LIEN SEARCH REPORT

GLOSSARY

There are certain terms used in Chain of Title searches, which may require clarification. This glossary is designed to provide definitions for some of the most common terms.

1. ENVIRONMENTAL LIEN:	The Environmental Lien is a record of a document/instrument filed by the City,
	County, State or Federal Government that prevents the conveyance of a property
	because of severe environmental problems existing on the premises.
2. BREAK IN CHAIN:	There may appear to be a break in the chain of title as indicated when the sequential tracing of ownership fails. An example of a break would be: <i>Smith to Jones. Jones to Wilson. White to Black.</i> The missing link is from Wilson to White. There are several possible reasons for this occurrence.
	 Due to the size or other physical characteristics of the property, there could be multiple owners at any time when tracing the history of the ownership of the property. There could be an "easement title" over some portion of the property, allowing for use of that portion for a specific purpose. There could be a "multi-percentage interest" in the property, with concurrent
	multiple owners making up 100% of the fee title. Then, a percentage owner deeds out his particular interest or a percentage of this interest to one or more parties. This causes a perceived break in the chain.
3. EASEMENT:	An easement is the right to enter and use another person's property: a non- possessor right to use another person's real property. Traditionally easements are granted to utility companies and other service organizations or as a right of access to another property.
4. MULTIPLE OWNERS:	When "others" or "et al" appears on the report in the owner category, it indicates multiple ownership of a single parcel, with too many names to record in summary. It is frequently used to denote more than a single owner. If the owners are a married couple, both names may appear on the report or may be denoted by "et ux". The term "owners' is usually used to indicate owners of multiple parcels, all recorded under a document that covers the multiple parcels.
5. MULTIPLE PARCELS:	Some properties are created by combining several adjoining parcels into one large parcel. When this occurs; there might be several different owners until the time of unification of the property. Sometimes the ownership appears to be cloudy until each owner conveys his/her interest to the single owner of the new larger parcel.

DISCLAIMER

The information contained in this report has been obtained from publicly available sources and other secondary sources of information produced by entities other than Banks Environmental Data, Inc (Banks). Although great care has been taken by Banks in compiling and checking the information contained in this report to insure that it is current and accurate, Banks disclaims any and all liability for any errors, omissions, or inaccuracies in such information and data, whether attributable to inadvertence or otherwise, and for any consequences arising therefrom. The data provided hereunder neither purports to be nor constitutes legal or medical advice. It is further understood that Banks makes no representations or warranties of any kind. Including, but not limited to, the warranties of fitness for a particular purpose of merchantability, nor any such representations or warranties to be implied with respect to the data furnished, and banks assumes no responsibility with respect to our customer's, its employees', clients', or customers' use thereof. Banks shall not be liable for any special, consequential Data, Inc (Banks) is limited to the monetary value paid for this report. The report is valid only for the geographical parameters specified on the cover page of this report, and any alteration or deviation from this description will require a new report. This report does not constitute a legal or licensed opinion.

659378

Official Records Nye County Nevada Requested By: Nye County Treasurer 06/05/06 4:30 PM Donna L. Motis, Recorder Fee: \$ State: \$ Dep:\cw Non-Conformity Fee \$ Trust Tax Deed (Title of Document) This cover page must be typed or printed. . بر

NYE COUNTY, STATE OF NEVDA

TRUST TAX DEED

FOR THE FISCAL YEAR A.D. 2003/04

KNOW ALL MEN BY THESE PRESENTS

THAT WHEREAS, GARY S. BUDAHL, AS COUNTY TREASURER AND EX-OFFICIO TAX RECEIVER IN AND FOR THE COUNTY OF NYE, STATE OF NEVADA, DID ON THE FIFTH (5) DAY OF JUNE 2006, SEIZE SAID PROPERTY, AFTER FIRST HAVING GIVEN DUE PUBLISHED NOTICE OF SUCH SEIZURE BY ADVERTISING THE SAME AS REQUIRED BY LAW, ALL OF THE PROPERTY HERINAFTER DESCRIBED, FOR THE TAXES, COSTS AND PENALTIES THEN EXISTING AGAINST SAID PROPERTY, TO WIT: FOR THE FISCAL YEAR A.D. 2003/04. WHICH SAID TAXES, COSTS AND PENALTIES WERE A LEGAL LIEN AGAINST THE SAID PROPERTY TO GARY S. BUDAHL, AS COUNTY TREASURER OF SAID COUNTY AND STATE, IN TRUST FOR THE USE AND BENEFIT OF SAID COUNTY AND STATE.

NOW THEREFORE, THIS INDENTURE WITNESSETH: THAT BY REASON OF THE PREMISES AND THE STATUTES OF NEVADA IN SUCH CASES MADE AND PROVIDED () GARY S BUDAHL, AS COUNTY TREASURER AND EX-OFFICIO TAX RECEIVER IN AND FOR SAID COUNTY AND STATE, HAVE GRANTED, BARGAINED AND CONVEYED UNTO GARY S. BUDAHL, COUNTY TREASURER, AND TO HIS SUCCESSORS IN OFFICE, IN TRUST FOR THE USE AND BENEFIT OF SAID COUNTY AND STATE DO BY THESE PRESENTS GRANT, BARGAIN, SELL AND CONVEY UNTO THE SAID GARY S. BUDAHL, COUNTY TREASURER, IN TRUST, ALL OF THE FOLLOWING DESCRIBED PROPERTY AND REAL ESTATE SITUATED IN THE SAID COUNTY AND STATE, FOR THE TAXES, COSTS AND PENALTIES DULY LEVIED UPON AND EXISTING AGAINST THE HEREINAFTER DESCRIBED PERSONS, REAL ESTATE AND IMPROVEMENTS THEREON SITUATE, AND WHICH SAID TAXES. COSTS AND PENALTIES WERE A PROPER AND LEGAL CHARGE UPON AND AGAINST SAID PROPERTY FOR THE FISCAL YEAR A.D. 2003/04 AND IN TRUST FOR YEARS A.D. 2004/05 AND A.D. 2005/06.

THAT IS TO SAY:

TO HAVE AND HOLD ALL AND SINGULAR THE FOREGOING DESCRIBED PREMISES, TOGETHER WITH THE APPURTENANCES THEREUNTO BELONGING, OR IN ANYWISE APPERTAINING, UNTO THE SAID GARY S. BUDAHL, COUNTY TREASURER, AND HIS SUCCESSORS IN OFFICE, IN TRUST FOR THE USE AND BENEFIT OF SAID STATE AND COUNTY, FOR THE TAXES AGAINST THE SAID DESCRIBED PROPERTY HELD IN TRUST FOR THE YEARS A.D. 2004/05 AND 2005/06.

IN WITNESS WHEREOF, THE SAID GARY S. BUDAHL, COUNTY TREASURER OF NYE COUNTY, STATE OF NEVADA, DOES HEREWITH SET HIS HAND THIS FIFTH (5) DAY OF JUNE, A.D. 2006.

NYÉ COUNTY TRÉASURER

STATE OF NEVADA)


)SS E)

COUNTY OF NYE

ON THE FIFTH (5) DAY OF JUNE, 2006, A.D. BEFORE ME, A NOTARY PUBLIC IN AND FOR NYE COUNTY, STATE OF NEVADA, PERSONALLY KNOWN TO ME TO BE THE SAID COUNTY TREASURER, AND TO BE THE SAME PERSON WHOSE NAME IS SUBSCRIBED TO THE FOREGOING INSTRUMENT, AND HE ACKNOWLEDGES TO ME THAT HE EXECUTED THE SAID INSTRUMENT AS SUCH COUNTY TREASURER, FREELY AND VOLUNTARILY AND FOR THE USES AND PURPOSES THEREIN MENTIONED.

IN WITNESS WHEREOF, I HAVE HEREUNTO SET MY HAND AND AFFIXES MY NOTARIAL SEAL THE DAY AND YEAR IN THIS CERTIFICATE FIRST ABOVE WRITTEN.

Juse , Poplaki



APPENDIX C

REGULATORY RECORDS DOCUMENTATION



TRACK ➤ INFO SERVICES, LLC

Environmental FirstSearchTM Report

Target Property:

APN 008-261-18

TONOPAH NV 89049

Job Number: 302965001

PREPARED FOR:

Ninyo & Moore 6700 Paradise Road, Suite E Las Vegas, Nevada 89119

10-28-09



Tel: (866) 664-9981

Fax: (818) 249-4227

Environmental FirstSearch is a registered trademark of FirstSearch Technology Corporation. All rights reserved.

Environmental FirstSearch Search Summary Report

Target Site: APN 008-261-18

TONOPAH NV 89049

FirstSearch Summary

Database	Sel	Updated	Radius	Site	1/8	1/4	1/2	1/2>	ZIP	TOTALS
NPL	Y	09-11-09	1.00	0	0	0	0	0	0	0
NPL Delisted	Ŷ	09-11-09	0.50	Õ	Õ	0	0	-	0	0
CERCLIS	Y	07-28-09	0.50	0	0	0	0	-	0	0
NFRAP	Y	07-28-09	0.50	0	0	0	0	-	0	0
RCRA COR ACT	Y	10-14-09	1.00	0	0	0	0	0	0	0
RCRA TSD	Y	10-14-09	0.50	0	0	0	0	-	0	0
RCRA GEN	Y	10-14-09	0.25	0	0	0	-	-	0	0
RCRA NLR	Y	10-14-09	0.12	0	0	-	-	-	0	0
Federal IC / EC	Y	08-06-09	0.25	0	0	0	-	-	0	0
ERNS	Y	09-13-09	0.12	0	0	-	-	-	0	0
Tribal Lands	Y	12-01-05	1.00	0	0	0	0	0	0	0
State/Tribal Sites	Y	04-06-09	1.00	0	0	0	0	0	0	0
State/Tribal SWL	Y	06-27-02	0.50	0	0	0	0	-	0	0
State/Tribal LUST	Y	04-06-09	0.50	0	0	0	0	-	0	0
State/Tribal UST/AST	Y	04-03-09	0.25	0	0	0	-	-	0	0
State/Tribal EC	Y	NA	0.25	0	0	0	-	-	0	0
State/Tribal IC	Y	NA	0.25	0	0	0	-	-	0	0
State/Tribal VCP	Y	NA	0.50	0	0	0	0	-	0	0
State/Tribal Brownfields	5 Y	04-06-09	0.50	0	0	0	0	-	0	0
- TOTALS -				0	0	0	0	0	0	0

Notice of Disclaimer

Due to the limitations, constraints, inaccuracies and incompleteness of government information and computer mapping data currently available to TRACK Info Services, certain conventions have been utilized in preparing the locations of all federal, state and local agency sites residing in TRACK Info Services's databases. All EPA NPL and state landfill sites are depicted by a rectangle approximating their location and size. The boundaries of the rectangles represent the eastern and western most longitudes; the northern and southern most latitudes. As such, the mapped areas may exceed the actual areas and do not represent the actual boundaries of these properties. All other sites are depicted by a point representing their approximate address location and make no attempt to represent the actual areas of the associated property. Actual boundaries and locations of individual properties can be found in the files residing at the agency responsible for such information.

Waiver of Liability

Although TRACK Info Services uses its best efforts to research the actual location of each site, TRACK Info Services does not and can not warrant the accuracy of these sites with regard to exact location and size. All authorized users of TRACK Info Services's services proceeding are signifying an understanding of TRACK Info Services's searching and mapping conventions, and agree to waive any and all liability claims associated with search and map results showing incomplete and or inaccurate site locations.

Environmental FirstSearch Site Information Report

Request Date: Requestor Nat Standard:			Search Type: Job Number: <mark>Filtered Rep</mark> o	302965001
	Target Site:	APN 008-261-18 TONOPAH NV 89049		
		Demographics		
Sites: 0	Ň	Рори	lation: NA	
Radon: -0.1 -	7.6 PCI/L			
		Site Location		
	Degrees (Decimal)	Degrees (Min/Sec)		<u>UTMs</u>
Longitude:	-117.219383	-117:13:10	Easting:	480753.832
Latitude:	38.059476	38:3:34	Northing:	4212230.936
			Zone:	11
		Comment		

Comment:

Additional Requests/Services

Adjacent ZIP Codes: 0 N	/lile(s)	Services:		
ZIP Code City Name	ST Dist/Dir Sel		Requested?	Date
		Sanborns	No	
		Aerial Photographs	No	
		Historical Topos	No	
		City Directories	No	
		Title Search/Env Liens	Yes	10/28/09
		Municipal Reports	No	
		Online Topos	Yes	10/28/09

Environmental FirstSearch Selected Sites Summary Report

Target Property	APN 008-261-18 TONOPAH NV 89049	JOB: 302965001
TOTAL: 0	GEOCODED: 0	NON GEOCODED: 0 SELECTED: 0
Page No. DB Type	Site Name/ID/Status	Address Dist/Dir Map ID



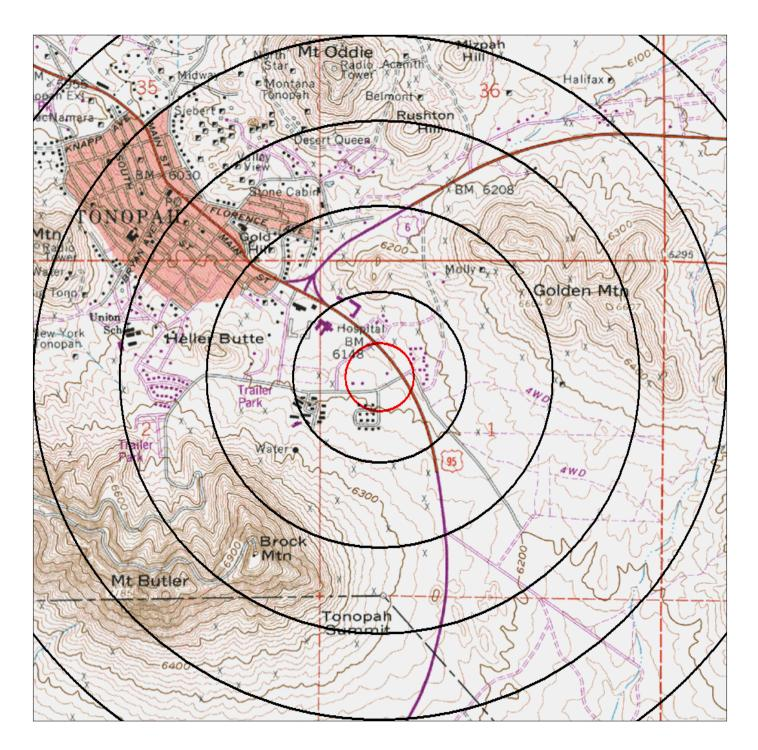
Environmental FirstSearch

Topo : 1.00 Mile Radius

Single Map



APN 008-261-18, TONOPAH NV 89049



Target Site (Latitude: 38.059476 Longitude: -117.219383)	Φ
Identified Site, Multiple Sites, Receptor	\mathbf{X}
NPL, DELNPL, Brownfield, Solid Waste Landfill (SWL) or Hazardous Waste	\boxtimes
Tribal Land	\boxtimes
Map Name: TONOPAH Date Created: 1960 Date Revised: 1982	
Map Reference Code: 38117-A2-TF-024	
Black Rings Represent 1/4 Mile Radii; Red Ring Represents 500 ft. Radius	

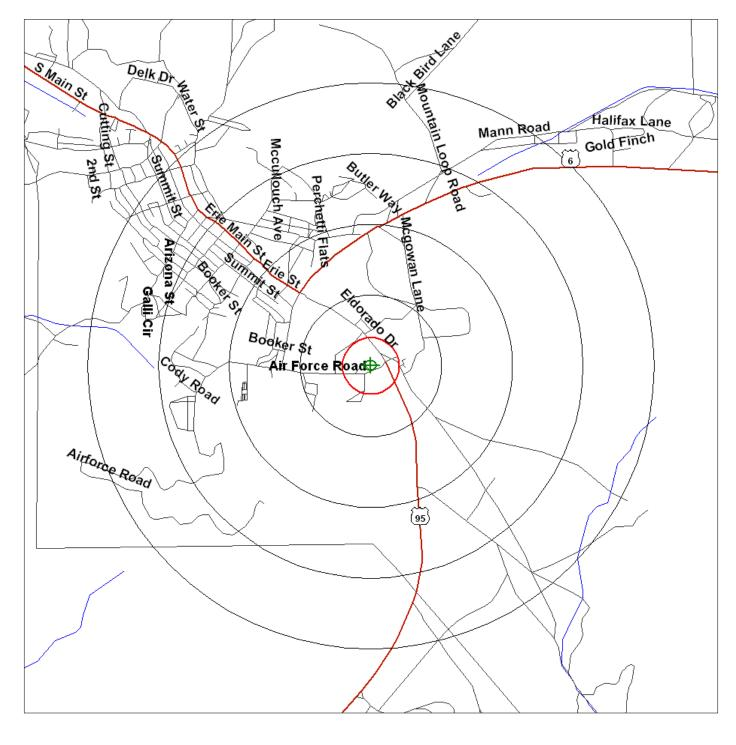
Source:



Environmental FirstSearch 1 Mile Radius Single Map:



APN 008-261-18, TONOPAH NV 89049



▲ 🔓

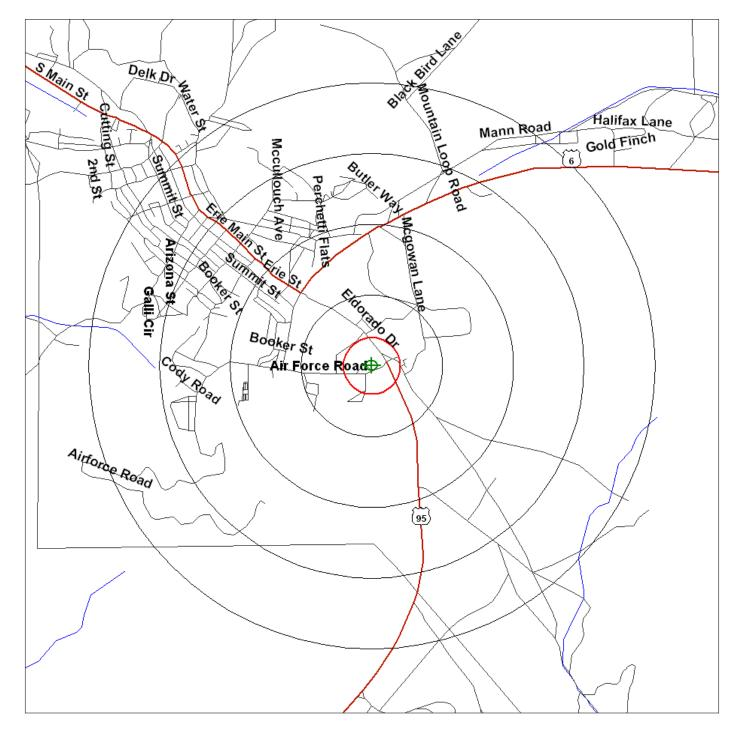
Target Site (Latitude: 38.059476 Longitude: -117.219383)	
Identified Site, Multiple Sites, Receptor	
NPL, DELNPL, Brownfield, Solid Waste Landfill (SWL), Hazardous Waste	ß
Triballand	Ē
Railroads	-
Black Rings Represent 1/4 Mile Radius; Red Ring Represents 500 ft. Radius	



Environmental FirstSearch 1 Mile Radius ASTM-05: NPL, RCRACOR, STATE



APN 008-261-18, TONOPAH NV 89049



A 🔓

Target Site (Latitude: 38.059476 Longitude: -117.219383)
Identified Site, Multiple Sites, Receptor
NPL, DELNPL, Brownfield, Solid Waste Landfill (SWL), Hazardous Waste
Triballand
Railroads
Black Rings Represent 1/4 Mile Radius; Red Ring Represents 500 ft. Radius



Environmental FirstSearch .5 Mile Radius ASTM-05: Multiple Databases

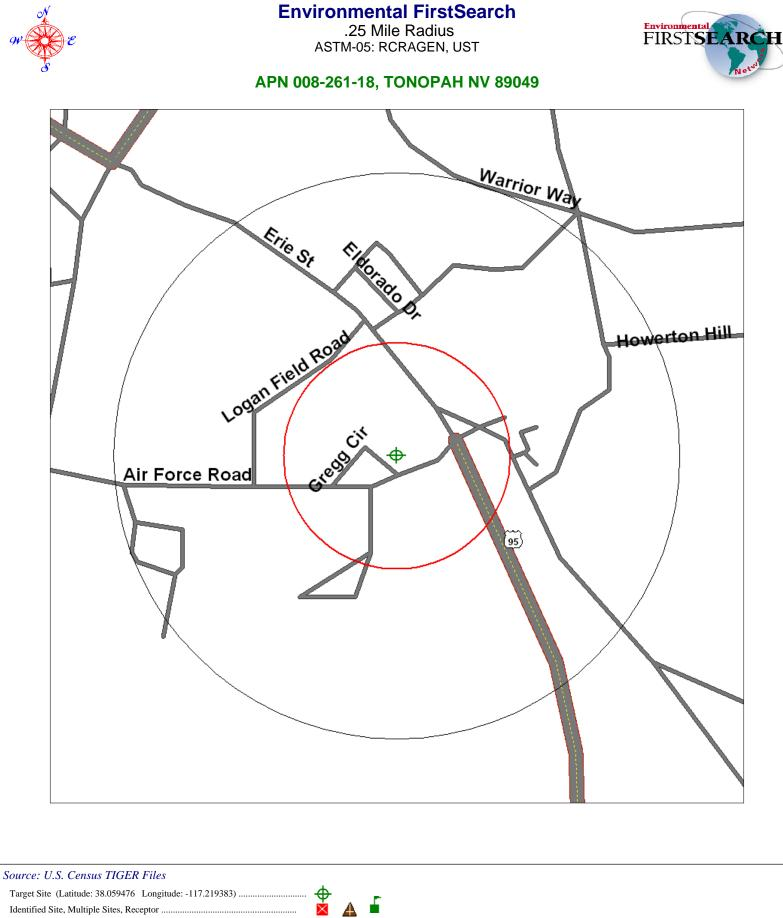


APN 008-261-18, TONOPAH NV 89049



A 🔓

Target Site (Latitude: 38.059476 Longitude: -117.219383)
Identified Site, Multiple Sites, Receptor
NPL, DELNPL, Brownfield, Solid Waste Landfill (SWL), Hazardous Waste
Triballand
Railroads
Black Rings Represent 1/4 Mile Radius; Red Ring Represents 500 ft. Radius



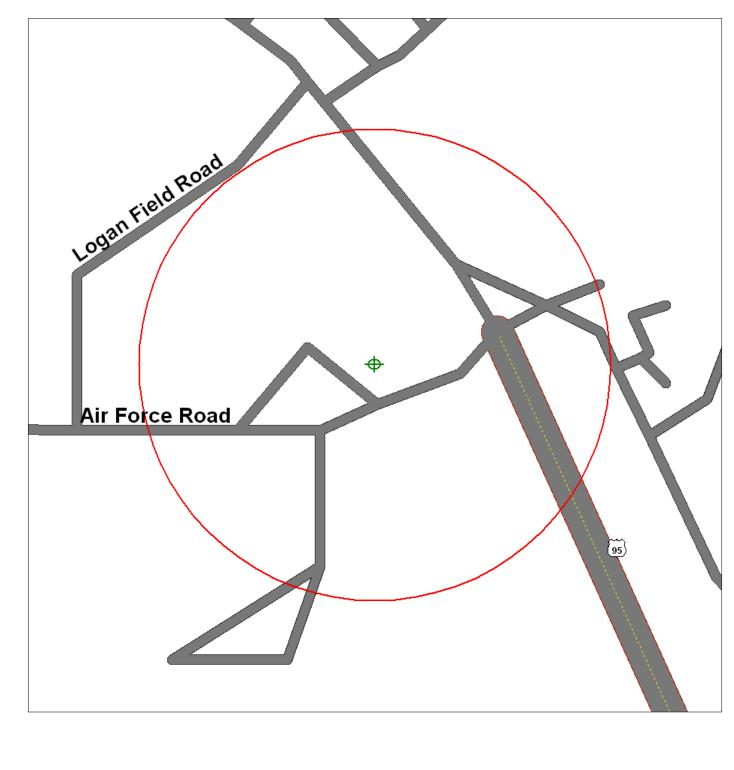
Target Site (Latitude: 38.059476 Longitude: -117.219383)
Identified Site, Multiple Sites, Receptor
NPL, DELNPL, Brownfield, Solid Waste Landfill (SWL), Hazardous Waste
Triballand
Railroads
Black Rings Represent 1/4 Mile Radius; Red Ring Represents 500 ft. Radius



Environmental FirstSearch .12 Mile Radius ASTM-05: ERNS, RCRANLR



APN 008-261-18, TONOPAH NV 89049



A 🖣

Target Site (Latitude: 38.059476 Longitude: -117.219383)
Identified Site, Multiple Sites, Receptor
NPL, DELNPL, Brownfield, Solid Waste Landfill (SWL), Hazardous Waste
Triballand
Railroads
Black Rings Represent 1/4 Mile Radius: Red Ring Represents 500 ft Radius

Environmental FirstSearch Site Detail Report

 Target Property:
 APN 008-261-18 TONOPAH NV 89049
 JOB: 302965001

No sites were found!

Environmental FirstSearch Descriptions

NPL: *EPA* NATIONAL PRIORITY LIST - The National Priorities List is a list of the worst hazardous waste sites that have been identified by Superfund. Sites are only put on the list after they have been scored using the Hazard Ranking System (HRS), and have been subjected to public comment. Any site on the NPL is eligible for cleanup using Superfund Trust money.

A Superfund site is any land in the United States that has been contaminated by hazardous waste and identified by the Environmental Protection Agency (EPA) as a candidate for cleanup because it poses a risk to human health and/or the environment.

FINAL - Currently on the Final NPL

PROPOSED - Proposed for NPL

NPL DELISTED: *EPA* NATIONAL PRIORITY LIST Subset - Database of delisted NPL sites. The National Oil and Hazardous Substances Pollution Contingency Plan (NCP) establishes the criteria that the EPA uses to delete sites from the NPL. In accordance with 40 CFR 300.425.(e), sites may be deleted from the NPL where no further response is appropriate.

DELISTED - Deleted from the Final NPL

CERCLIS: *EPA* COMPREHENSIVE ENVIRONMENTAL RESPONSE COMPENSATION AND LIABILITY INFORMATION SYSTEM (CERCLIS)- CERCLIS is a database of potential and confirmed hazardous waste sites at which the EPA Superfund program has some involvement. It contains sites that are either proposed to be or are on the National Priorities List (NPL) as well as sites that are in the screening and assessment phase for possible inclusion on the NPL.

PART OF NPL- Site is part of NPL site

DELETED - Deleted from the Final NPL FINAL - Currently on the Final NPL NOT PROPOSED - Not on the NPL NOT VALID - Not Valid Site or Incident PROPOSED - Proposed for NPL

REMOVED - Removed from Proposed NPL

SCAN PLAN - Pre-proposal Site

WITHDRAWN - Withdrawn

NFRAP: *EPA* COMPREHENSIVE ENVIRONMENTAL RESPONSE COMPENSATION AND LIABILITY INFORMATION SYSTEM ARCHIVED SITES - database of Archive designated CERCLA sites that, to the best of EPA's knowledge, assessment has been completed and has determined no further steps will be taken to list this site on the National Priorities List (NPL). This decision does not necessarily mean that there is no hazard associated with a given site; it only means that, based upon available information, the location is not judged to be a potential NPL site.

NFRAP – No Further Remedial Action Plan

- P Site is part of NPL site
- D Deleted from the Final NPL
- F Currently on the Final NPL
- N Not on the NPL
- O Not Valid Site or Incident
- P Proposed for NPL
- R Removed from Proposed NPL
- S Pre-proposal Site
- W-Withdrawn

RCRA COR ACT: *EPA* RESOURCE CONSERVATION AND RECOVERY INFORMATION SYSTEM SITES - Database of hazardous waste information contained in the Resource Conservation and Recovery Act Information (RCRAInfo), a national program management and inventory system about hazardous waste handlers. In general, all generators, transporters, treaters, storers, and disposers of hazardous waste are required to provide information about their activities to state environmental agencies. These agencies, in turn pass on the information to regional and national EPA offices. This regulation is governed by the Resource Conservation and Recovery Act (RCRA), as amended by the Hazardous and Solid Waste Amendments of 1984. RCRAInfo facilities that have reported violations and subject to corrective actions.

RCRA TSD: EPA RESOURCE CONSERVATION AND RECOVERY INFORMATION SYSTEM

TREATMENT, STORAGE, and DISPOSAL FACILITIES. - Database of hazardous waste information contained in the Resource Conservation and Recovery Act Information (RCRAInfo), a national program management and inventory system about hazardous waste handlers. In general, all generators, transporters, treaters, storers, and disposers of hazardous waste are required to provide information about their activities to state environmental agencies. These agencies, in turn pass on the information to regional and national EPA offices. This regulation is governed by the Resource Conservation and Recovery Act (RCRA), as amended by the Hazardous and Solid Waste Amendments of 1984.

Facilities that treat, store, dispose, or incinerate hazardous waste.

RESOURCE CONSERVATION AND RECOVERY INFORMATION SYSTEM RCRA GEN: EPA GENERATORS - Database of hazardous waste information contained in the Resource Conservation and Recovery Act Information (RCRAInfo), a national program management and inventory system about hazardous waste handlers. In general, all generators, transporters, treaters, storers, and disposers of hazardous waste are required to provide information about their activities to state environmental agencies. These agencies, in turn pass on the information to regional and national EPA offices. This regulation is governed by the Resource Conservation and Recovery Act (RCRA), as amended by the Hazardous and Solid Waste Amendments of 1984. Facilities that generate or transport hazardous waste or meet other RCRA requirements.

LGN - Large Quantity Generators

SGN - Small Quantity Generators

VGN - Conditionally Exempt Generator.

Included are RAATS (RCRA Administrative Action Tracking System) and CMEL (Compliance Monitoring & Enforcement List) facilities.

RCRA NLR: EPA RESOURCE CONSERVATION AND RECOVERY INFORMATION SYSTEM SITES

- Database of hazardous waste information contained in the Resource Conservation and Recovery Act Information (RCRAInfo), a national program management and inventory system about hazardous waste handlers. In general, all generators, transporters, treaters, storers, and disposers of hazardous waste are required to provide information about their activities to state environmental agencies. These agencies, in turn pass on the information to regional and national EPA offices. This regulation is governed by the Resource Conservation and Recovery Act (RCRA), as amended by the Hazardous and Solid Waste Amendments of 1984.

Facilities not currently classified by the EPA but are still included in the RCRAInfo database. Reasons for non classification:

Failure to report in a timely matter.

No longer in business.

No longer in business at the listed address.

No longer generating hazardous waste materials in quantities which require reporting.

Federal IC / EC: EPA BROWNFIELD MANAGEMENT SYSTEM (BMS) - database designed to assist EPA in collecting, tracking, and updating information, as well as reporting on the major activities and accomplishments of the various Brownfield grant Programs.

FEDERAL ENGINEERING AND INSTITUTIONAL CONTROLS- Superfund sites that have either an engineering or an institutional control. The data includes the control and the media contaminated.

ERNS: EPA/NRC EMERGENCY RESPONSE NOTIFICATION SYSTEM (ERNS) - Database of incidents reported to the National Response Center. These incidents include chemical spills, accidents involving chemicals (such as fires or explosions), oil spills, transportation accidents that involve oil or chemicals, releases of radioactive materials, sightings of oil sheens on bodies of water, terrorist incidents involving chemicals, incidents where illegally dumped chemicals have been found, and drills intended to prepare responders to handle these kinds of incidents. Data since January 2001 has been received from the National Response System database as the EPA no longer maintains this data.

Tribal Lands: DOI/BIA INDIAN LANDS OF THE UNITED STATES - Database of areas with boundaries established by treaty, statute, and (or) executive or court order, recognized by the Federal Government as territory in which American Indian tribes have primary governmental authority. The Indian Lands of the United States map layer shows areas of 640 acres or more, administered by the Bureau of Indian Affairs. Included are Federally-administered lands within a reservation which may or may not be considered part of the reservation.

State/Tribal Sites: NV DOC CORRECTIVE ACTION CASES- The Bureau of Corrective Actions maintains a list of clean-up evaluations and actions regarding sites with actual or potential contamination that could affect groundwater. This includes various types of sites including those regulated under Nevada State legislation described in detail in the Nevada State web site under legislation section NAC445.226-NAC445.2739.

State/Tribal SWL: *NV DOC* SOLID WASTE LANDFILLS-This division maintains an inventory of various solid waste facilities including open, closed, & permitted landfills, dumps, pesticide sites, and transfer stations. The inventory notes landfill class type and if the site is a private or government facility.

State/Tribal LUST: *NV DOC* LEAKING UNDERGROUND STORAGE TANKS- This division maintains an inventory of sites with leaking underground storagetanks. It includes sites with tanks under investigation for potentialleaks, confirmed leaks, and those to be closed.

WASHOE COUNTY LEAKING UNDERGROUND STORAGE TANKS- This department maintains a list of sites with leaking underground storagetanks. It includes sites with tanks under investigation for potentialleaks, confirmed leaks, and those to be closed or needing emergency action.

State/Tribal UST/AST: *NV DOC/EPA 9* UNDERGROUND STORAGE TANKS- This division maintains an inventory of underground storage tanks.

INDIAN LANDS UST LIST-A listing of underground storage tanks currently on Indian lands under federal jurisdiction. Nevada Indian Lands USTs are administered by US EPA Region 9.

ABOVE GROUND STORAGE TANKS- This division maintains an inventory of sites with above ground storage tanks. For more information regarding specific sites, please call the number listed above.

Please Note: AST sites are listed within the UST area of the First Search reports. They can be identified as AST sites by the site ID number. The site ID number islocated in the Site Summary or Site Details section of the report. The site ID notes "AST" before the agency id.

State/Tribal Brownfields: *NV DOC/EPA* BROWNFIELDS SITES- The Bureau of Corrective Actions maintains a list of brownfield sites as part of its listing of clean-up evaluations and actions regarding sites with actual or potential contamination that could affect groundwater. The NDEP defines a brownfield as an abandoned, idled, or underused industrial or commercial properties taken out of productive use because of real or perceived risks from environmental contamination.

Brownfields Management System (BMS) is an analytical database designed to assist EPA in collecting, tracking, and updating information, as well as reporting on the major activities and accomplishments of the various Brownfield grant Programs.

RADON: *NTIS* NATIONAL RADON DATABASE - EPA radon data from 1990-1991 national radon project collected for a variety of zip codes across the United States.

Environmental FirstSearch Database Sources

NPL: EPA Environmental Protection Agency Updated quarterly NPL DELISTED: EPA Environmental Protection Agency Updated quarterly **CERCLIS:** EPA Environmental Protection Agency Updated quarterly NFRAP: EPA Environmental Protection Agency. Updated quarterly **RCRA COR ACT:** *EPA* Environmental Protection Agency. Updated quarterly RCRA TSD: EPA Environmental Protection Agency. Updated quarterly RCRA GEN: EPA Environmental Protection Agency. *Updated quarterly* RCRA NLR: EPA Environmental Protection Agency Updated quarterly Federal IC / EC: EPA Environmental Protection Agency Updated quarterly ERNS: EPA/NRC Environmental Protection Agency Updated semi-annually Tribal Lands: DOI/BIA United States Department of the Interior

Updated annually

State/Tribal Sites: NV DOC The Nevada Department of Conservation and Natural Resources, Division of

Updated quarterly/when available

State/Tribal SWL: *NV DOC* The Nevada Department of Conservation and Natural Resources, Division of Environmental Protection (NDEP), Bureau of Corrective Actions

Updated annually/when available

State/Tribal LUST: *NV DOC* The Nevada Department of Conservation and Natural Resources, Division of Environmental Protection (NDEP), Bureau of CorrectiveActions Phone: (775) 687-4670 Washoe County Department of Environmental Health

Updated quarterly/when available

State/Tribal UST/AST: *NV DOC/EPA 9* The Nevada Department of Conservation and Natural Resources, Division of Environmental Protection (NDEP), Bureau of Corrective Actions Phone: (775) 687-4670 US EPA Region 9, Underground Storage Tank Program

Updated quarterly/when available

State/Tribal Brownfields: *NV DOC/EPA* The Nevada Department of Conservation and Natural Resources, Division of Environmental Protection (NDEP), Bureau of Corrective Actions Phone: (775) 687-4670

Updated when available

RADON: NTIS Environmental Protection Agency, National Technical Information Services

Updated periodically

Environmental FirstSearch Street Name Report for Streets within 1 Mile(s) of Target Property

Target Property:

APN 008-261-18 TONOPAH NV 89049 **JOB:** 302965001

Street Name	Dist/Dir	Street Name	Dist/Dir
20 Yard	0.39 NW	Magnolia Ave	0.38 NW
Air Force Rd	0.02 SE	Mann Rd	0.86 NE
Airforce Rd	0.58 SW	Mc Quillan St	1.00 NW
Arizona St	0.59 NW	McCullouch Ave	0.68 NW
Bailey Ln	0.85 NW	McCullouch Creek	0.60 NW
Belmont Ave	0.51 NW	McCullough Ave	0.63 NW
Black Bird Ln	0.95 NE	McGowan Ln	0.27 NE
Booker St	0.31 NW	Merlin Rocky Ct	0.53 NW
Brougher Ave	0.84 NW	Midway Gulch Rd	0.93 NW
Bryan Ave	0.69 SW	Mineral St	0.75 NW
Burro Ave	0.73 NW	Mizpah Cir	0.47 NW
Butler Ave	0.47 NW	Montana St	0.81 NW
Butler Way	0.59 NE	Mountain Loop Rd	0.73 NE
California Ave	0.31 NW	Nikki Ave	0.44 NW
Central St	0.34 NW	Occidental Dr	0.60 NW
Charles St	0.82 NW	Oddie Ave	0.95 NW
Cody Rd	0.62 SW	Perchetti Flats	0.53 NW
Conner Dr	0.15 NW	Prospect St	0.32 NW
Corona Ave	0.93 NW	Queen	0.69 NW
Court House Rd	0.53 NW	S Main St	0.78 NW
Cresent Dr	0.61 NW	Sawtooth Rd	0.33 NW
Cross Ave	0.70 NW	Silver Cir	0.66 NW
Cross St	0.77 NW	Silver Creek	0.61 NW
Desert Queen Dr	0.60 NW	South Rd	0.40 NW
Desert Queen Rd	0.61 NW	South St	0.64 NW
Edwards St	0.97 NW	St Patrick St	0.56 NW
Eldorado Dr	0.13 NE	Stewart St	1.00 NW
Ellis St	0.59 NW	Summit St	0.39 NW
Erie Main St	0.63 NW	Thomas Rd	0.58 SW
Erie St	0.05 NE	Tonopah Ave	0.56 NW
Eureka St	0.81 NW	United States Highwa	0.36 NW
Everett St	0.78 NW	United States Highwa	0.06 NE
Florence Ave	0.47 NW	University St	0.56 NW
Frankee St	0.45 NW	Utah Arizona St	0.61 NW
Galli Cir	0.81 NW	Utah St	0.67 NW
Gregg Cir	0.02 SE	Valley View Ave	0.52 NW
Hertel Ave	0.55 NW	Van Skee Ln	0.86 NW
Howerton Hill	0.11 NW	Ve Tr	0.98 NW
Idaho Cir	0.62 NW	Victoria Rd	0.54 SW
Idaho St	0.60 NW	Warrior Way	0.27 NE
Ketten Rd	0.60 NE	Water St	0.95 NW
Logan Field Rd	0.09 NW		

APPENDIX D

HISTORICAL RESEARCH DOCUMENTATION

D-1 - Historical Topographic Maps D-2 - Aerial Photograph

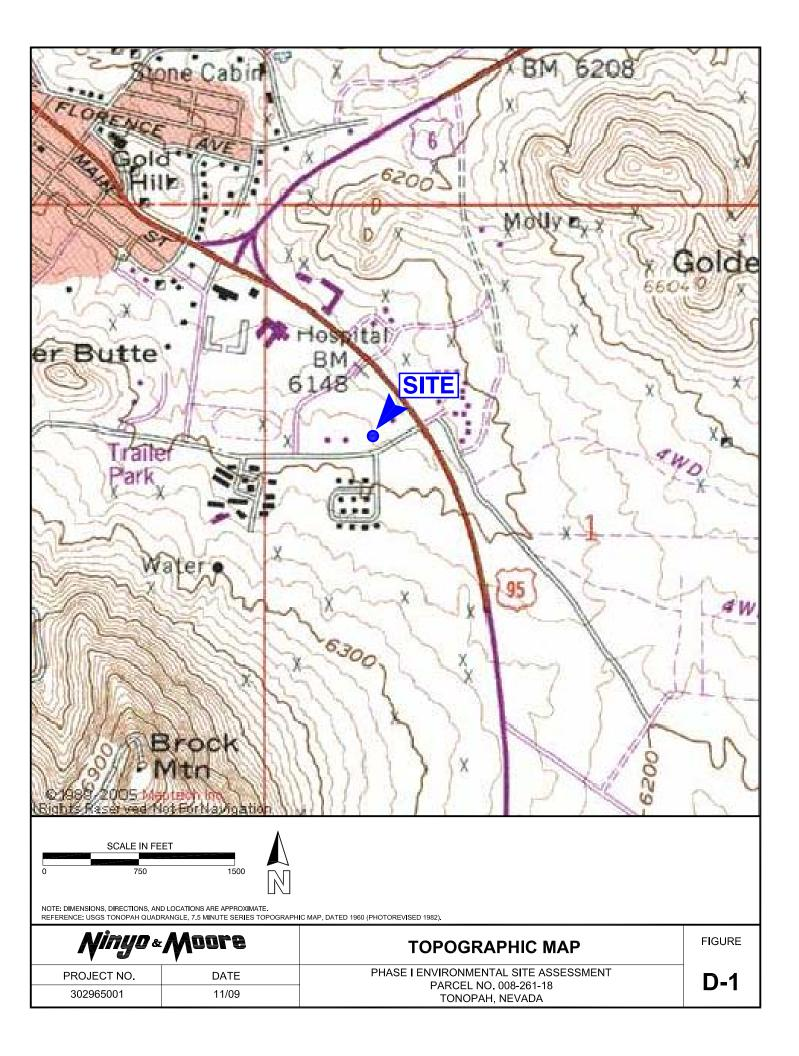


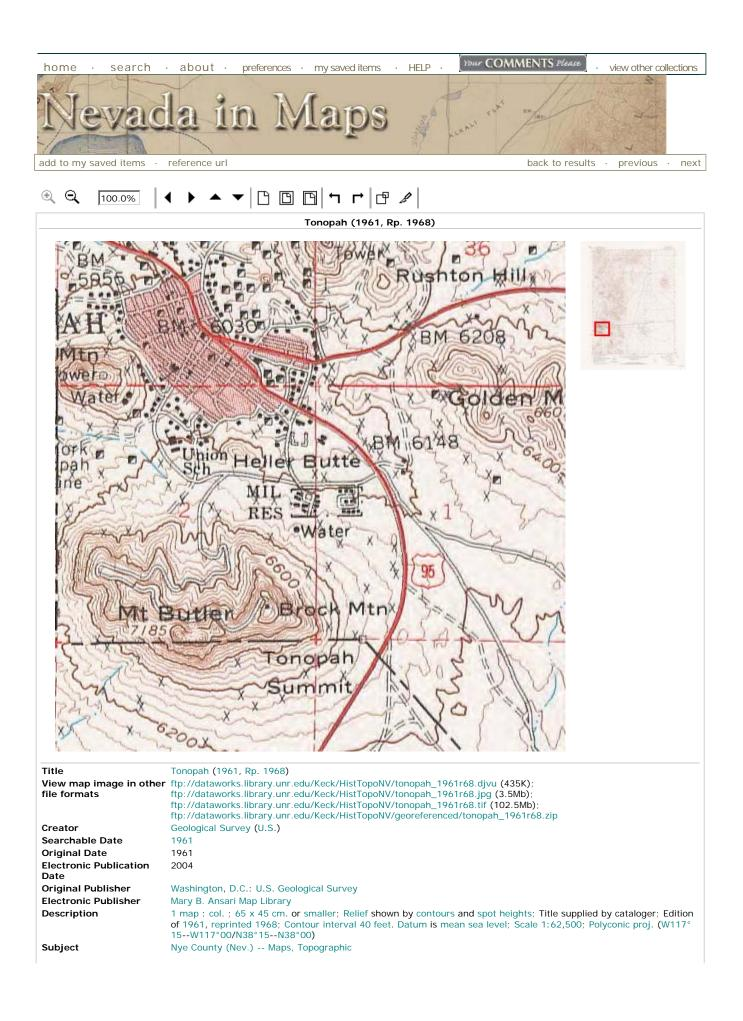
APPENDIX D-1

HISTORICAL RESEARCH DOCUMENTATION

Historical Topographic Maps





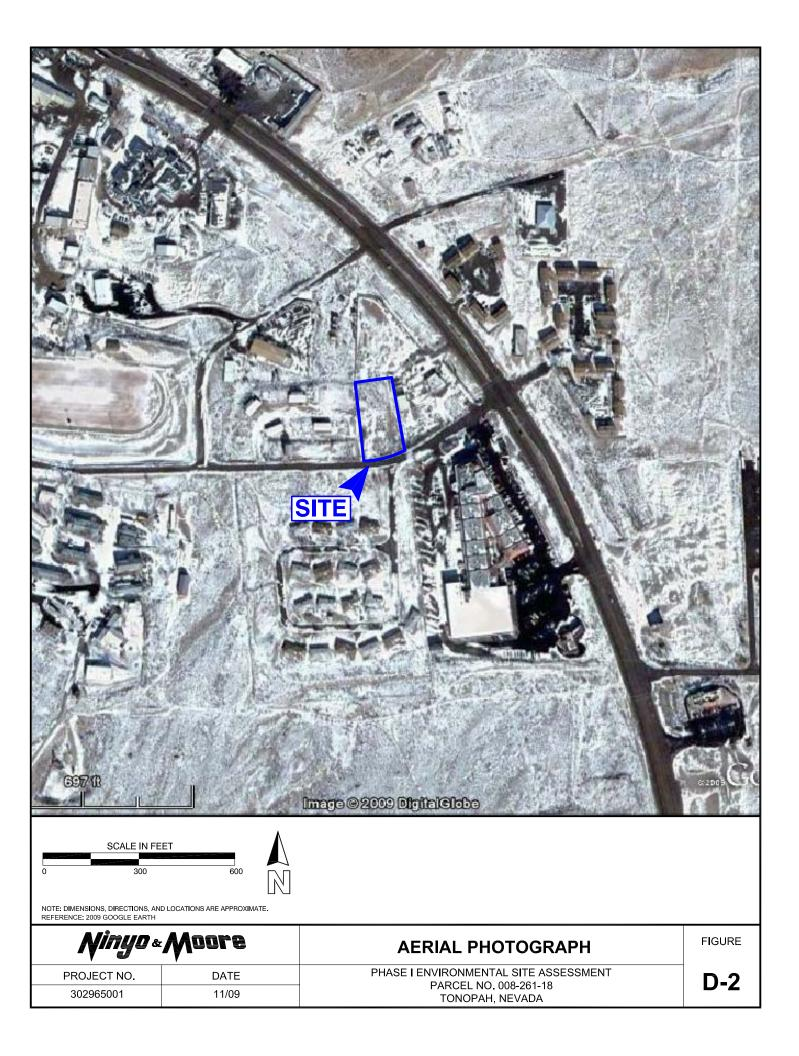


APPENDIX D-2

HISTORICAL RESEARCH DOCUMENTATION

Aerial Photograph





APPENDIX E

INTERVIEW DOCUMENTATION

- E-1 Owner Interview Documentation
- E-2 Local Governmental Officials Interview Documentation



APPENDIX E-1

INTERVIEW DOCUMENTATION

Owner Interview Documentation



PHASE I ENVIRONMENTAL SITE ASSESSMENT SITE INFORMATION QUESTIONNAIRE

Please answer the following questions in good faith and to the best of your knowledge, and provide as much detail as possible. Thank you for your assistance.

General Information	
Site Name: Parcel 008-261-18	
Street Addresses (list all addresses, current and Unaddressed Parcel - Air Force Road and High	historical): vay 95
Assessor's Parcel Number(s): Parcel 008-261-1	8
City/State/Zip: Tonopah, NV, 89049	
Site Owner: Nye County	
Current Site Occupants (name and nature of bus	siness):
Site Description	
Size of Site (acreage/square feet):	0.728 Acres
Date(s) of construction of current buildings:	unknown
No. of Buildings/No. of Floors:	2 vacant lots
Square Footage of Building(s):	n/a
Construction Type (tilt-up, wood-framed, etc.)	n/a
Current Site Use(s)/Dates of Operation:	Vacant
Type of heating/cooling system(s): (electric, natural gas, other):	n/a
Location of heating/cooling system (roof, boiler room, etc.):	n/a
Utility Information	
Name of water supplier:	Tonopah Public Utilities
Name of electrical/natural gas utility company:	NV Energy
Name of sewer services provider.	Tonopah Public Utilities
Is site on a septic system?	None
Trash pick-up/waste management method:	Hoss Disposal
Equipment On the Site (please list number	er and location of current or historical features)
Underground storage tanks?	n/a
Aboveground storage tanks?	n/a
Elevators/type (hydraulic, traction)?	n/a
Hydraulic lifts?	n/a
Electrical transformers?	n/a

PHASE I ENVIRONMENTAL SITE ASSESSMENT SITE INFORMATION QUESTIONNAIRE

Please answer the following questions in good faith and to the best of your knowledge, and provide as much detail as possible. Thank you for your assistance.

Floor drains?	n/a			
Sumps and/or clarifiers?	n/a			
Wells (water, oil, geothermal, dry, groundwa- ter)?	n/a			
Pipelines crossing the site (underground or aboveground)?	n/a			
Hazardous Building Materials				
Any asbestos-containing materials on the site?	Unknown			
Any lead-based paint on the site?	Unknown			
Hazardous Materials/Wastes				
Please describe on-site processes involving the use of chemicals. Unknown				
Are hazardous materials present on the site, including pesticides, maintenance supplies, pool chemicals? If so, please de- scribe the materials and method of storage. Unknown				
Are hazardous wastes generated or stored on the site? If so, please describe the wastes and method of storage and dis- posal. Unknown				
Site History				
What is the history of the site? What activities have occurred on the site in the past (e.g., ranching, residential, auto main- tenance, etc.)? Residential Units				
Automotive Repair	 Agricultural (farming or ranching) 			
Commercial printing	 Shooting range 			
Were any structures or features (sheds, barns, homes, etc.) located on the site in the past that have since been demolished or are no longer obvious? Yes. Traller pads.				
Has there been any dumping or burning of trash on the site (legally or illegally)? Unknown.				
Have fill soils ever been brought to the site (e.g., to fill in a canyon, provide foundation for a structure, etc.)? Yes.				
Have any major building renovation/demolition activities been performed at the site? Unknown				
How deep is groundwater at the site? Unknown				
posal. Unknown Site History What is the history of the site? What activities have occurred on the site in the past (e.g., ranching, residential, auto main- tenance, etc.)? Residential Units Has the site been used for any of the following (circle or describe): • Gas Station • Automotive Repair • Dry Cleaning • Commercial printing • Commercial printing Were any structures or features (sheds, barns, homes, etc.) located on the site in the past that have since been demolished or are no longer obvious? Yes. Trailer pads. Has there been any dumping or burning of trash on the site (legally or illegally)? Unknown. Have fill soils ever been brought to the site (e.g., to fill in a canyon, provide foundation for a structure, etc.)? Yes. Have any major building renovation/demolition activities been performed at the site? Unknown				

н.ы

PHASE I ENVIRONMENTAL SITE ASSESSMENT SITE INFORMATION QUESTIONNAIRE

Please answer the following questions in good faith and to the best of your knowledge, and provide as much detail as possible. Thank you for your assistance.

Environmental Issues

Are you aware of any current or former environmental issues at the site or at any nearby properties (spills, cleanups, groundwater contamination, etc.)? If so, please describe. Unknown

Are you aware of any of the following issues associated with the site or adjacent properties (circle or describe):

- Surface water run-on or run-off problems No.
- Standing water No.
- Stained soil No.
- Distressed vegetation/wildlife No.
- Foul odors No.

Are you aware of any contamination existing in soils or groundwater on the site, currently or in the past? No.

Are you aware of any environmental cleanup liens or deed restrictions against the site that are filed or recorded under federal, tribal, state or local law? No.

Are you aware of any activity and/or land use limitations, such as engineering controls, land use restrictions, or institutional controls that are in place at the site and /or have been filed or recorded in a registry under federal, tribal, state or local law?

No.

As the user of this Phase I ESA, do you have any specialized knowledge or experience related to the site or nearby properties? For example, are you involved in the same line of business as the current or former occupants of the site or an adjoining property so that you would have specialized knowledge of the chemicals and processes used by this type of business? (User only) No.

Does the purchase price being paid for the site reasonably reflect the fair market value of the site? if you conclude that there is a difference, have you considered whether the lower purchase price is because contamination is known or believed to be present at the site? Unknown

Are you aware of commonly known or reasonably ascertainable information about the site that would help the environmental professional to identify conditions indicative of releases or threatened releases? For example, as the user,

- do you know the past uses of the site?
- do you know of any specific chemicals that are present or once were present?
- do you know of any spills or other chemical releases that have taken place?
- do you know of any environmental cleanups that have taken place?

Air Force Housing - Department of Defense

As the user of this Phase I ESA, based on your knowledge and experience related to the site, are there any obvious indicators that point to the presence or likely presence of contamination at the site? (User only) None.

APPLICATION AND ACT IN

r. >

PHASE I ENVIRONMENTAL SITE ASSESSMENT SITE INFORMATION QUESTIONNAIRE

Please answer the following questions in good faith and to the best of your knowledge, and provide as much detail as possible. Thank you for your assistance.

Environmental Reports, Permits and Documentation Are there any environmental permits for equipment/activities on the site? None. Are you aware of any previous environmental reports or other documents that have been prepared regarding the site? None. What is the reason that this Phase I ESA is being conducted? Redevelopment or reuse for housing. What is the type of site transaction that will occur? (e.g., sale, purchase, refinance, exchange, etc.) Unknown. Can you provide contact information for former owners, occupants, or managers of the site? U.S. Air Force - Department of Defense Can you provide copies of title reports, tax records, land title records, zoning or land use records for the site? Nye County staff can assist. Who is the site contact, and how can they best be reached? James Eason, Town Manager **BEC Environmental** Nye County Staff 775-482-6336 702-304-9830 775-482-Any other persons who are knowledgeable about the history or environmental status of the site? If so, please provide contact information. U.S. Air Force - Department of Defense Please inform us if there are any confidentiality concerns associated with preparation of this report. For example, would it be appropriate for us to interview neighbors, if necessary? Unknown Name of Individual Completing this Questionnaire: James Eason Title/ Company: Town Manager/Town of Tonopah

Date Questionnaire Completed: 12/02/2009

ames lason

Signature/Date:

APPENDIX E-2

INTERVIEW DOCUMENTATION

Local Governmental Officials Interview Documentation



Ryan Jones

 Subject:
 APNs 008-261-18, 008-261-19, 008-261-45, 008-271-15, and 008-271-16

 Entry Type:
 Phone call

 Company:
 NDEP - Carson City, NV.

 Start:
 Wed 10/28/2009 3:15 PM

 End:
 Wed 10/28/2009 3:20 PM

 Duration:
 5 minutes

المراجع والمتحد والمحمد المراجع والمراجع والمراجع والمراجع والمحمد والمحمد والمحمد والمحمد والمحمد والمحمد

.

Spoke with Gail White (File Review Manager) regarding the subject sites. She stated that no information is available for unaddressed properties.

1

APPENDIX F

ENVIRONMENTAL PROFESSIONAL QUALIFICATIONS



RYAN C. JONES, CEM PROJECT GEOLOGIST

EDUCATION

BS, Geology, 2003, University of Southern Indiana, Evansville, Indiana

REGISTRATIONS AND CERTIFICATIONS

CEM 2129 (Nevada)

Asbestos Abatement Consultant IM 1189 (Nevada)

AHERA-accredited Building Inspector for Asbestos

AHERA-accredited Contractor/Supervisor for Asbestos

EPA-certified Lead Inspector/Risk Assessor (Nevada)

EPA-certified Lead Inspector/Risk Assessor (Arizona)

40-Hour OSHA HAZWOPER Health and Safety Training

ACI Concrete Field Testing Technician -Grade I

NITON XRF Spectrum Analyzer

Visible Emissions Certification

Dust Monitor and Dust Control Certification

PROFESSIONAL AFFILIATIONS

Association of Environmental and **Engineering Geologists** Environmental Information Association

Mr. Jones' professional experience includes performing all phases of environmental surveys of residential, commercial, and industrial properties, including the assessment, quantification, and sampling of hazardous materials such as asbestos, lead-based paint and mold; performing Phase I Environmental Site Assessments, including historical property reviews, site reconnaissance, and data compilation; conducting groundwater monitoring, well injections, and sampling; and preparing comprehensive environmental reports.

REPRESENTATIVE PROJECT EXPERIENCE

Reid Gardner Power Station, Moapa, Nevada: Project Manager during the preparation of quarterly monitoring reports for submission with a discharge monitoring report. Duties included collection of groundwater samples from over 80 monitoring wells, seven evaporation ponds, and five Muddy River samples; laboratory oversight; and preparation of written reports documenting our analysis, conclusions, and recommendations.

Floyd Lamb State Park, Las Vegas, Nevada: Project Geologist during a Phase I Environmental Site Assessment (ESA) for a 2.040-acre park. Mr. Jones' duties included reviewing federal, state, and county environmental records, historical site use documents, aerial photographs, and topographic maps; performing a site reconnaissance; and aiding in preparation of a Phase I ESA report documenting the work scope, findings, and conclusions and recommendations.

Bonneville Underpass Remediation System, Las Vegas, Nevada: Project Manager providing environmental consulting services for the Bonneville Avenue underpass remediation system located at the 600 Block of Bonneville Avenue, approximately 500 feet west of Main Street. Mr. Jones performed routine maintenance on the remediation system, conducted the quarterly groundwater monitoring and sampling, and prepared the guarterly monitoring report.

Red Rock Hotel and Casino, Las Vegas, Nevada: Project Manager during a mold remediation clearance evaluation for contaminated pool pump rooms. The affected areas were placed under negative pressure and mold-contaminated building materials were removed. Following visual inspections of the rooms, mold spore traps were used to collect air samples from discreet areas. Collected indoor air samples were compared to outdoor ambient air samples. Utilizing EPA recommended criteria, the pool pump rooms were cleared for re-occupancy.

Former 5th Street School, Las Vegas, Nevada: Asbestos/Lead Inspector during an asbestos and lead-based paint survey of six buildings for the purpose of renovation and demolition. Mr. Jones' duties included following AHERA and HUD guidelines for the collection of asbestos bulk samples and XRF/paint chip samples in each building, visual assessment of surfaces, data interpretation, and aiding in preparation of a comprehensive written report.

Bellagio Hotel and Casino, Aquifer Pumping Test, Las Vegas, Nevada: Staff Geologist for an aquifer pumping test performed for a new employee parking garage located at the Bellagio Hotel and Casino. Mr. Jones observed the installation a pumping well and four water monitoring wells, logged soil characteristics during drilling, conducted soil and water testing, and prepared a comprehensive written report. The results were used to plan appropriate disposal procedures for the soil cuttings generated during well installation and the groundwater generated during the aquifer pumping test.



RYAN C. JONES, CEM

PAGE 2 OF 2

REPRESENTATIVE PROJECT EXPERIENCE (continued)

New Economy Lot, McCarran International Airport, Clark County, Nevada: Project Manager during preparation of a sitespecific Health and Safety Plan (HASP) and an Environmental Management Plan (EMP) for an 11-parcel, 44.3-acre site formerly used for rental car facilities at the McCarran International Airport. Mr. Jones' duties included providing health and safety oversight of the contractor and monitoring compliance with the approved HASP; performing sampling and analysis of suspected contaminated soil encountered during construction activities; and managing segregation and disposal of excavated contaminated soil.

City Center Resort, Las Vegas, Nevada: Staff Geologist for aquifer pumping tests and a soil and groundwater sampling assessment for the City Center Resort located on the Bellagio property at 3600 Las Vegas Boulevard South. Duties included observing the installation of five observation wells and 20 pumping wells, collecting groundwater samples for laboratory analysis of volatile organic compounds, and collecting soil samples for analysis of extractable total petroleum hydrocarbons and metals, including arsenic, barium, cadmium, chromium, lead, mercury, selenium, and silver. Mr. Jones also prepared a final report including laboratory results, boring logs, figures, and conclusions and recommendations.

Gateway Remediation System, Las Vegas, Nevada: Senior Staff Geologist for this groundwater remedial action of a former gasoline station site. This major street improvement project had petroleum hydrocarbon contamination in the soil and groundwater in the proposed roadway realignment. Ninyo & Moore was contracted by the City of Las Vegas to remediate the site while maintaining traffic and pedestrian flow. Mr. Jones performed routine maintenance on the remediation system, injected hydrogen peroxide solution into selected monitoring wells, conducted the quarterly groundwater monitoring and sampling, and prepared the quarterly monitoring report.

Reid Gardner Power Station, Moapa, Nevada: Project Manager during the preparation of quarterly monitoring reports for submission with a discharge monitoring report. Duties included collection of groundwater samples from over 80 monitoring wells, seven evaporation ponds, and five Muddy River samples, oversight of laboratory, and preparation of written reports including documentation to support our analysis, conclusions, and recommendations.

Caesar's Hotel and Casino, Former Dry Cleaning Facility Remediation, Las Vegas, Nevada: Staff Geologist for the remediation of a former dry cleaner located in the basement of Caesar's Hotel and Casino. Mr. Jones observed the removal of a sanitary sewer drainpipe contaminated with tetrachloroethene (PCE); sampled associated soil and wastewater to assess the extent of contamination; and disposed of the sanitary sewer drainpipe and associated concrete floor slabs, floor drains, and wastewater appropriately. Mr. Jones's duties also included the preparation of a comprehensive written report.

Rebel Oil, Las Vegas, Nevada: Senior Staff Geologist for this former gasoline station remediation project, which included quarterly groundwater monitoring and injection of hydrogen peroxide into groundwater monitoring wells. Duties included collection of samples of groundwater, injection of hydrogen peroxide solution into selected monitoring wells, compilation of quarterly groundwater monitoring data into a database and quarterly monitoring report, design and oversight of remedial action, coordination of system and well abandonment, and coordination of contractors and project staff.



Experience | Quality | Commitment

GREGORY A. BECK, CEM CHIEF ENVIRONMENTAL SCIENTIST

EDUCATION

MBA, 1990, University of North Florida, Jacksonville, Florida

MS, Biology, 1982, Florida Institute of Technology, Melbourne, Florida

BS, Biology, 1979, Florida Institute of Technology, Melbourne, Florida

REGISTRATIONS AND CERTIFICATIONS

CEM 1874 (Nevada) 40-Hour OSHA HAZWOPER Health and Safety Training Mr. Beck's professional experience includes acquisition, documentation and dissemination of data related to all phases of environmental investigations and projects. These activities include performance of a site reconnaissance, oversight of drilling activities, logging of subsurface geologic conditions, soil and groundwater sampling, and monitoring well installation, including development, purging, and monitoring. Mr. Beck also analyzes field, laboratory, and office data; and coordinates project-related work of staff personnel.

REPRESENTATIVE PROJECT EXPERIENCE

Brownfields Assessment Grant Administration, North Las Vegas, Nevada: Project Manager during administration of a Brownfields Community-Wide Petroleum Assessment grant for the City of North Las Vegas. Mr. Beck's duties included implementing the administrative and programmatic conditions of the Cooperative Agreement establishing the grant conditions, including preparation and submission of quarterly progress reports and MBE/WBE Utilization Reports, management of Phase I and II Environmental Site Assessments (ESAs), submission of Phase I and II assessment reports, and coordinating closeout activities, including preparation of a Final Summary Report upon expiration of the grant.

Cornerstone Redevelopment Area, Henderson, Nevada: Project Manager for this Nevada Division of Environmental Protection (NDEP) Brownfields project involving preparation of a Phase I Environmental Site Assessment (ESA); submission of a Sampling and Analysis Plan (SAP) to the USEPA Region 9 for approval; performance of a Phase II ESA which included installation of groundwater monitoring wells; sampling and analysis of soil, groundwater, and surface water; and preparation of a report. Mr. Beck coordinated with state and local officials; provided supervision over field personnel and subcontractors to assure that activities conformed to the approved Sampling and Analysis Plan; prepared project reports and other documents; reviewed extensive regulatory files to determine the likely sources and extent of this contamination; and tracked project expenditures to assure that the budget was not exceeded.

Supplemental Environmental Impact Statement, Clark County, Nevada: Project Manager for preparation of the Hazardous Materials and Geologic Hazards sections of the SEIS. Mr. Beck reviewed state and federal regulations, geologic maps and literature; drafted new Hazardous Materials sections for the SEIS; and coordinated updating of the Geologic Hazards sections of the existing EIS.

Apex Mine Processing Facility, St. George, Utah: Project Manager for the oversight of decommissioning activities for a former manganese and tungsten processing facility outside St. George, Utah. Mr. Beck reviewed closure plans; reviewed laboratory analytical data; attended progress meetings; briefed the Bureau of Indian Affairs and the Shivwits Band of the Paiute Indian Tribe; and prepared response documents.

Beatty Habitat Trails, Nye County, Nevada: Project Manager during a Phase I ESA and mine audit survey of 7,230 acres of Bureau of Land Management land designated for inclusion in the Beatty Habitat Trails system. Mr. Beck performed a field survey of the designated acreage, including a field survey of abandoned mines and prospect holes located within 1/8-mile of the acreage; reviewed various historical databases, including aerial photographs; performed a database search of state and federal regulatory databases; and prepared various summary reports.



Experience | Quality | Commitment

GREGORY A. BECK, CEM

PAGE 2 OF 2

REPRESENTATIVE PROJECT EXPERIENCE (continued)

Gowan Outfall, Lone Mountain Branch, North Las Vegas, Nevada: Technical Reviewer for a Phase I Environmental Site Assessment (ESA) and Section 8 Environmental Analysis of 2 miles of reinforced concrete box flood control structure along Lone Mountain Road in North Las Vegas, Nevada. Mr. Beck provided technical support to the Project Manager; and reviewed Phase I ESA and Section 8 Environmental Analysis reports.

Tonopah Airport, Tonopah, Nevada: Project Manager for this state Brownfields financed project involving preparation of a Phase I Environmental Site Assessments (ESA) of the Tonopah Airport, formerly known as the Tonopah Army Air Force base, located on US Highway 6, 7 miles east of Tonopah, Nevada. The Phase I ESA identified recognized environmental conditions relating to leaking tanks and fuel product lines, spilled chemicals, and spilled petroleum products from maintenance facilities. Mr. Beck prepared a Sampling and Analysis Plan for the Phase II ESA to address these conditions, including installation of 26 soil borings in six general sampling areas and laboratory analysis of soil samples; and prepared a Phase II summary report.

Wetlands Park and Flamingo Arroyo Trail, Clark County, Nevada: Technical Advisor for 14 Phase I ESA of 27 parcels of undeveloped land comprising approximately 100 acres located adjacent to the Las Vegas and Flarningo Washes in Clark County, Nevada. The Phase I ESAs are part of the land acquisition process by Clark County Public Works for the proposed improvements at the Wetlands Park and the Flamingo Arroyo Trail. Duties included services as client liaison; providing technical support to the Project Manager; and reviewing the final reports.

1600, 1630, and 1736 North Las Vegas Boulevard, North Las Vegas, Nevada: Project Manager for a Phase I ESA and a Phase II ESA of four parcels totaling approximately 24 acres in North Las Vegas, Nevada. The Phase I and II ESAs were performed under Community-Wide Brownfields petroleum and hazardous substances assessment grants, respectively awarded to the City of North Las Vegas by the United States Environmental Protection Agency (EPA). Mr. Beck's duties included reviewing federal, state, and county environmental records, historical site use documents, aerial photographs, and topographic maps; coordinating a site reconnaissance, fieldwork, and installation of groundwater monitoring wells; preparing a Sampling and Analysis Plan; and preparing Phase I and Phase II ESA reports documenting the work scope, findings, and conclusions and recommendations.

15 West Owens Avenue, Las Vegas, Nevada: Project Manager during a Phase I ESA for a 4.86-acre parcel. Mr. Beck's duties included reviewing federal, state, and county environmental records, historical site use documents, aerial photographs, and topographic maps; coordinating a site reconnaissance; and preparing a Phase I ESA report documenting the work scope, findings, and conclusions and recommendations.

1510 North Decatur Boulevard, Las Vegas, Nevada: Project Manager during a Phase I ESA for a 7.89-acre parcel. Mr. Beck's duties included reviewing federal, state, and county environmental records, historical site use documents, aerial photographs, and topographic maps; coordinating a site reconnaissance; and preparing a Phase I ESA report documenting the work scope, findings, and conclusions and recommendations.

Gowan Outfall, Lone Mountain Branch, North Las Vegas, Nevada: Technical Reviewer for this Phase I ESA and Section 8 Environmental Analysis of approximately 2 miles of planned reinforced concrete box flood control structure along Lone Mountain Road in North Las Vegas, Nevada. Duties included providing technical support to the Project Manager and reviewing Phase I ESA and Section 8 Environmental Analysis reports.

Lamb Boulevard Improvements, Interstate 15 to Clark County 215, North Las Vegas, Nevada: Technical reviewer for a Phase I ESA and Section 14 Analysis of a flood control channel alignment comprised of two sections totaling 1.5 miles along Lamb Boulevard in North Las Vegas, Nevada. Duties included supervision and oversight of the review of historical records and regulatory files, performance of a site reconnaissance and interviews with site owners and/or operators to identify evidence of releases of petroleum or hazardous materials on or in the vicinity of the site, and preparation of a Phase I Environmental Site Assessment Report. For the Section 14 Analysis, duties included supervision and oversight of the review of the project impact on groundwater, land use, and recreation visual resources, socioeconomics, environmental justice, cultural resources, paleontologic resources, air quality, geology and soils, surface water, and terrestrial and aquatic biological resources.



Experience | Quality | Commitment